


Draft Environmental Impact Statement for Washington Union Station Expansion Project

## Appendix A5a -

# **Action Alternatives Refinement Report**

**Appendix A-1 – Action Alternatives Refinement Drawings** 



January 2020



This page intentionally left blank.



# Washington Union Station Expansion Project

Action Alternatives Refinement Report Appendices

JANUARY 2020

**BEYER BLINDER BELLE | GRIMSHAW** 

### Contents

#### Introduction

Appendix A provides supporting information to the Alternatives Refinement Report in the form of drawings representing the Action Alternatives and additional study materials presented during the Proponents' Workshops and other coordination sessions. Section A-1 documents a full complement of drawings for all program elements carried to the end of Design Refinement, including the rail terminal, bus facility, public parking, for-hire vehicles, and other supporting elements.

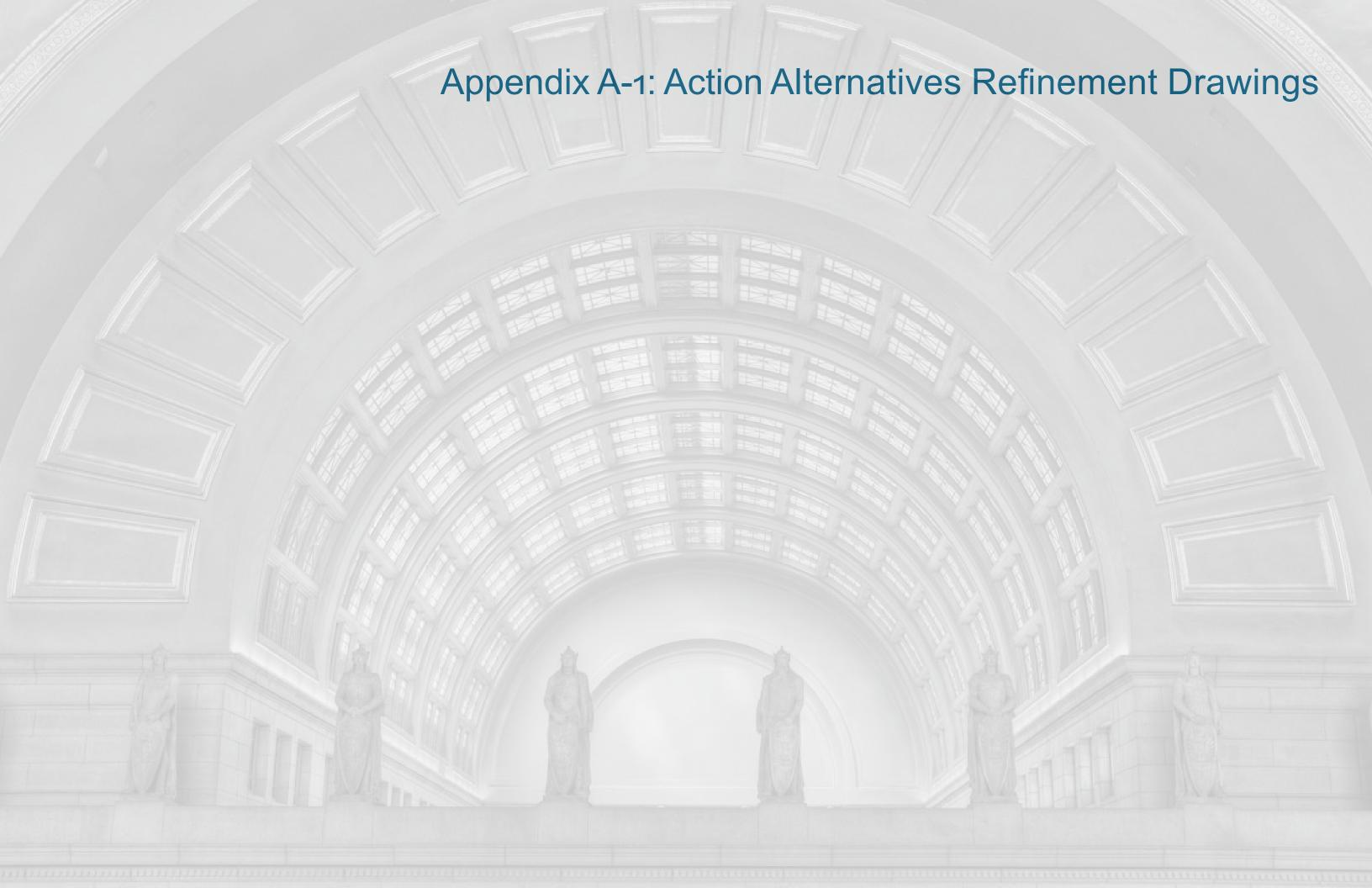
Appendix A-1: Action Alternatives Refinement Drawin	igs
Appendix A-2: Compendium of Relevant Studies	
A-2.1: Terminal Infrastructure (TI)	2

A-2.2: Accessibility and Egress A-2.3: Passenger and Boarding Control A-2.4: Station Support Function 6 A-2.5: Train Hall Compartmentalization 8 A-2.6: Zoning Assumptions 10 A-2.7: H Street Bridge Coordination 14 A-2.8: K Street Access and Operations 18 A-2.9: Constructability Inputs 19 A-2.10: Deck Level Area Allocation 22 A-2.11: Columbus Circle Roadway Modifications 28

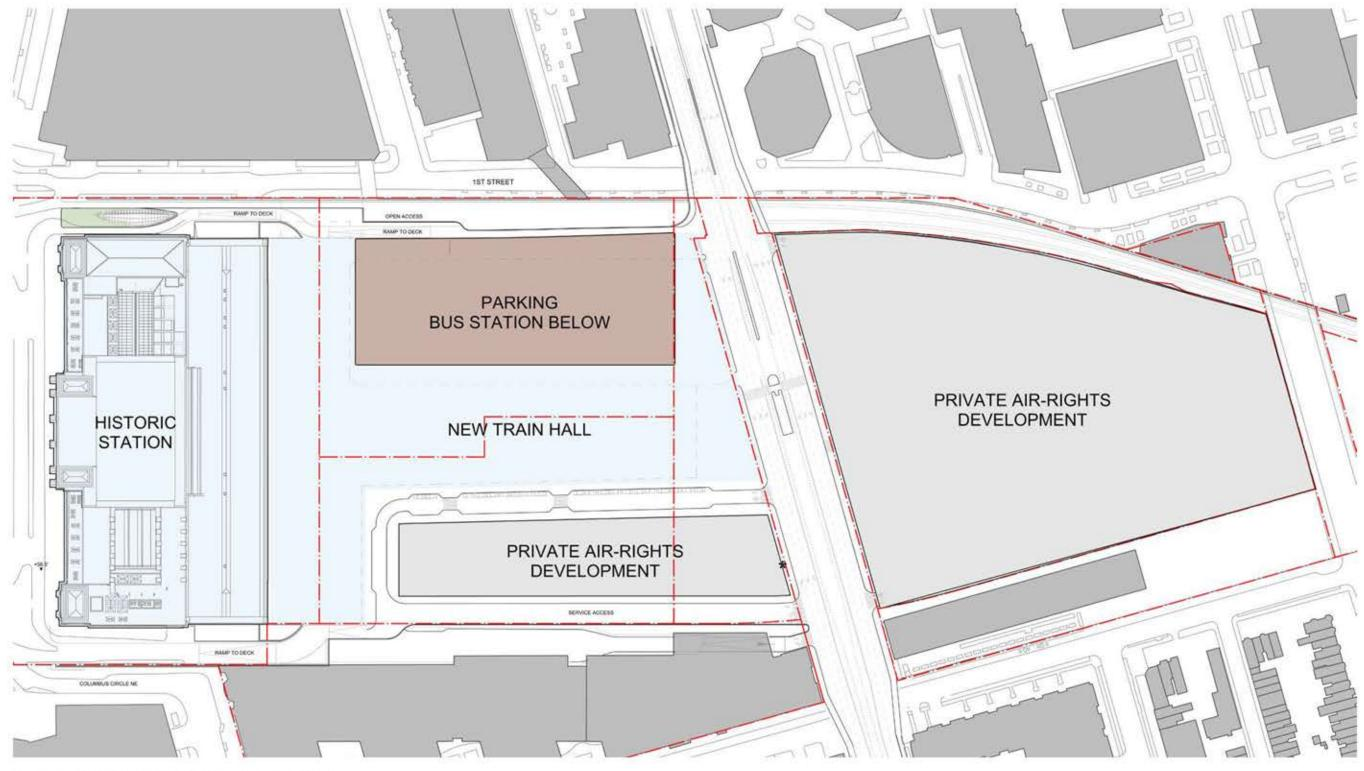
Appendix B: Station Infrastructure Report

Appendix C: Pedestrian Circulation Report


Appendix D: Reference Memoranda



Drawing Number	Drawing Type	Name	Total Pages
WUS001-007	Plan	Roof/Site Plan	7
WUS008-009	Plan	Deck Level Three Plan	2
WUS010-016	Plan	Deck Level Two Plan	7
WUS017-023	Plan	Deck Level One Plan	7
WUS0024-027	Plan	Station/Platform Main Level (TI 14)	4
WUS028	Plan	Station/Platform Main Level (TI 16)	1
WUS029-032	Plan	Lower Concourse Level (TI 14)	4
WUS033	Plan	Lower Concourse Level (TI 16)	1
WUS034-035	Plan	B1 Parking/BOH Level	2
WUS036	Plan	B2 Parking/BOH Level	1
WUS037	Plan	Typical Foundation Level Plan	1
WUS038-043	Section	Transverse Section: Through Midblock South of H Street	6
WUS044-048	Section	Transverse Section: Through Midblock North of H Street	5
WUS049-060	Section	Longitudinal Section: Through Central Concourse	12
WUS061	Section	Transverse Section: Through South of H Street	1
WUS062	Section	Transverse Section: Through Middle of H Street	1
WUS063	Section	Transverse Section: Through H Street at Western Edge Near 1st Street	1
WUS064	Section	Transverse Section: Through H Street at Crest	1
WUS065	Section	Transverse Section: Through H Street at Eastern Edge Near 2nd Street	1

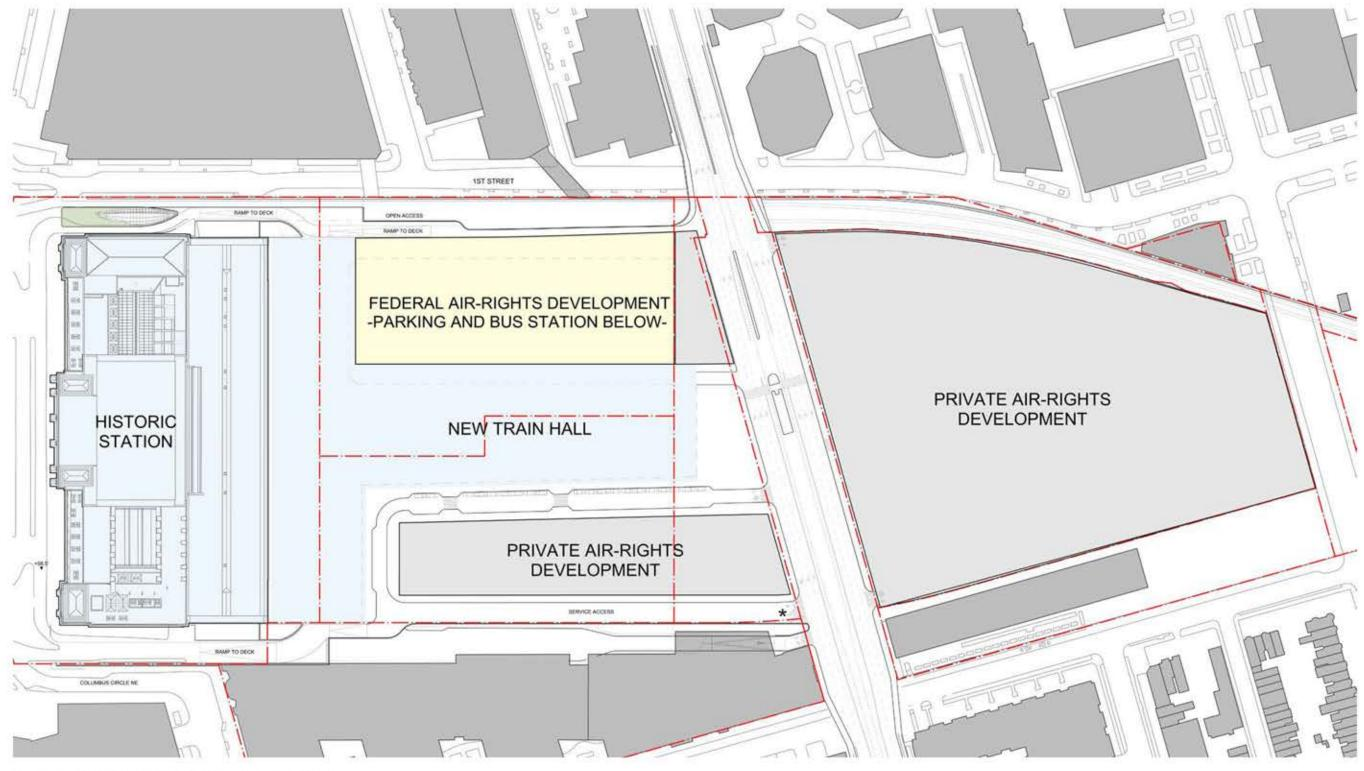







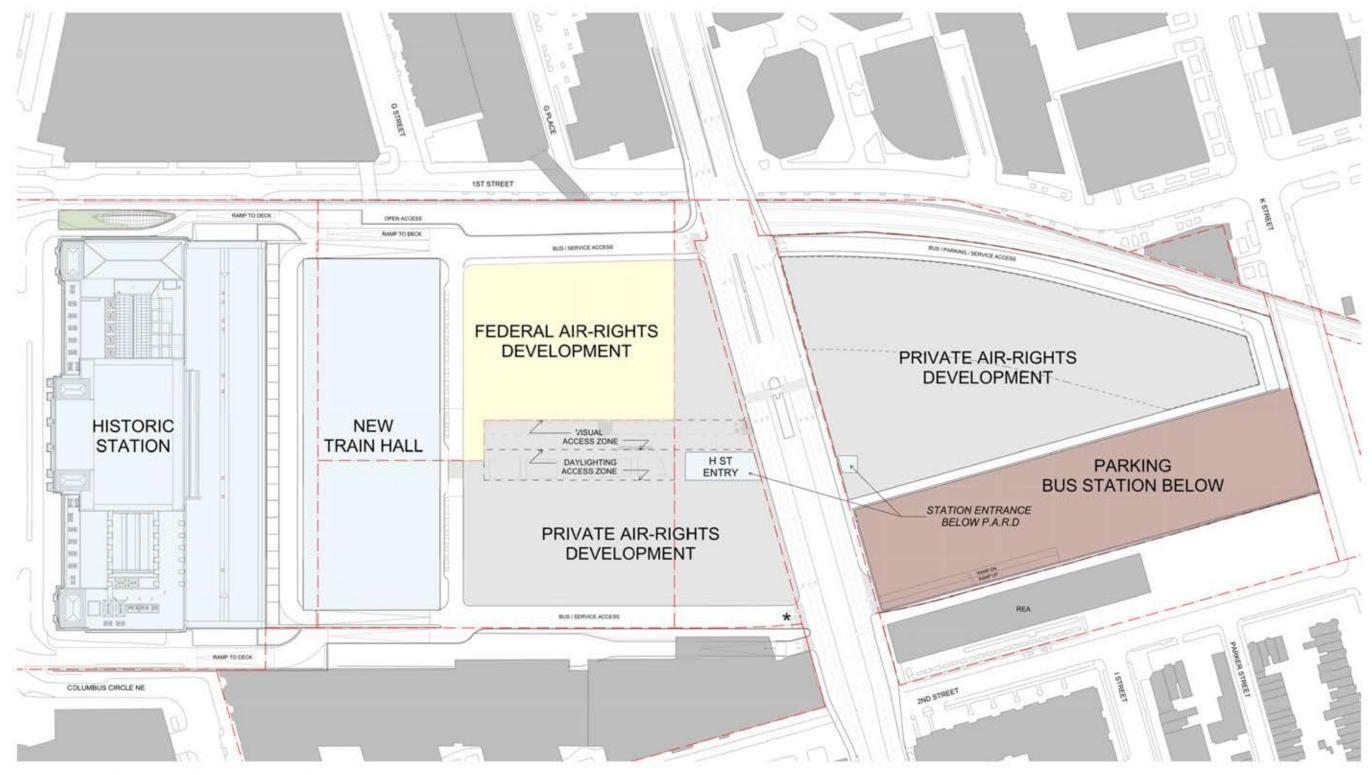


DRAWING NO.




\*Southeast intersection configuration pending input from DDOT

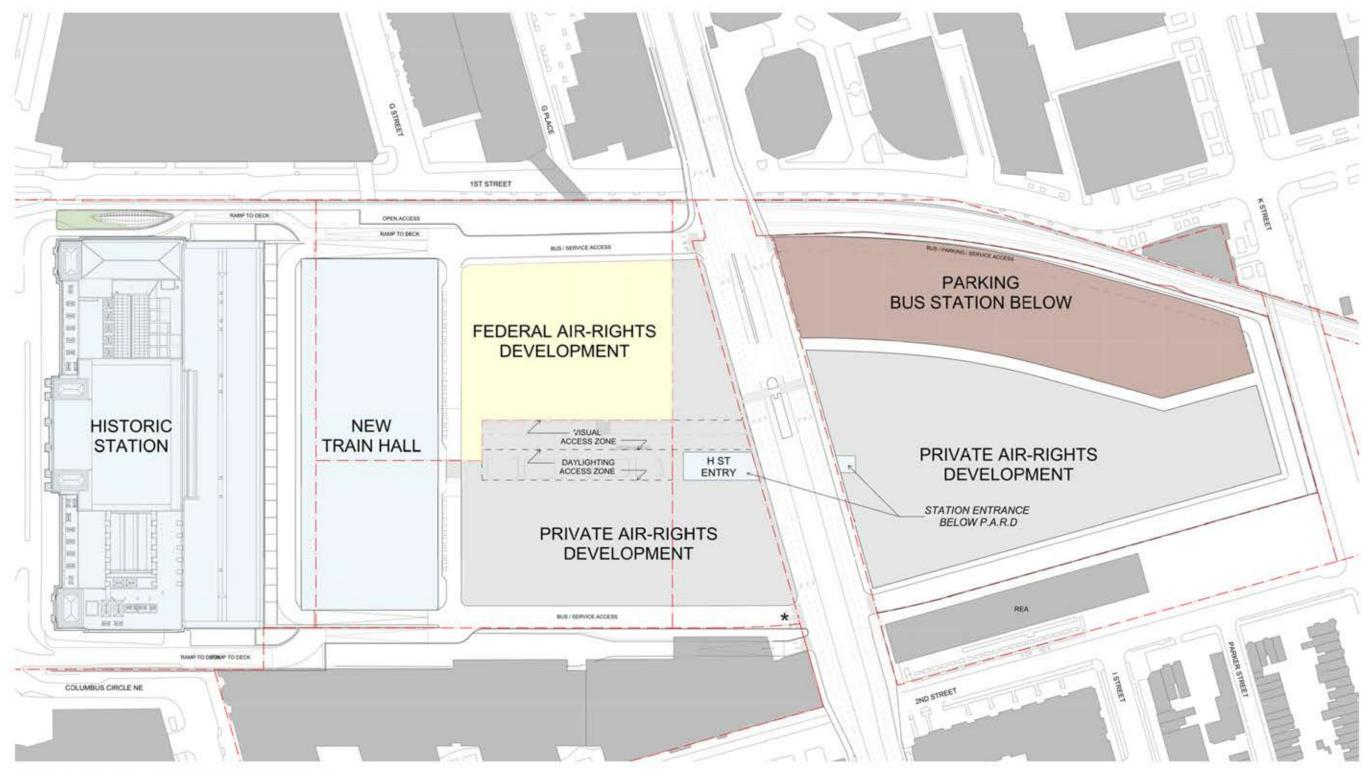




\*Southeast intersection configuration pending input from DDOT



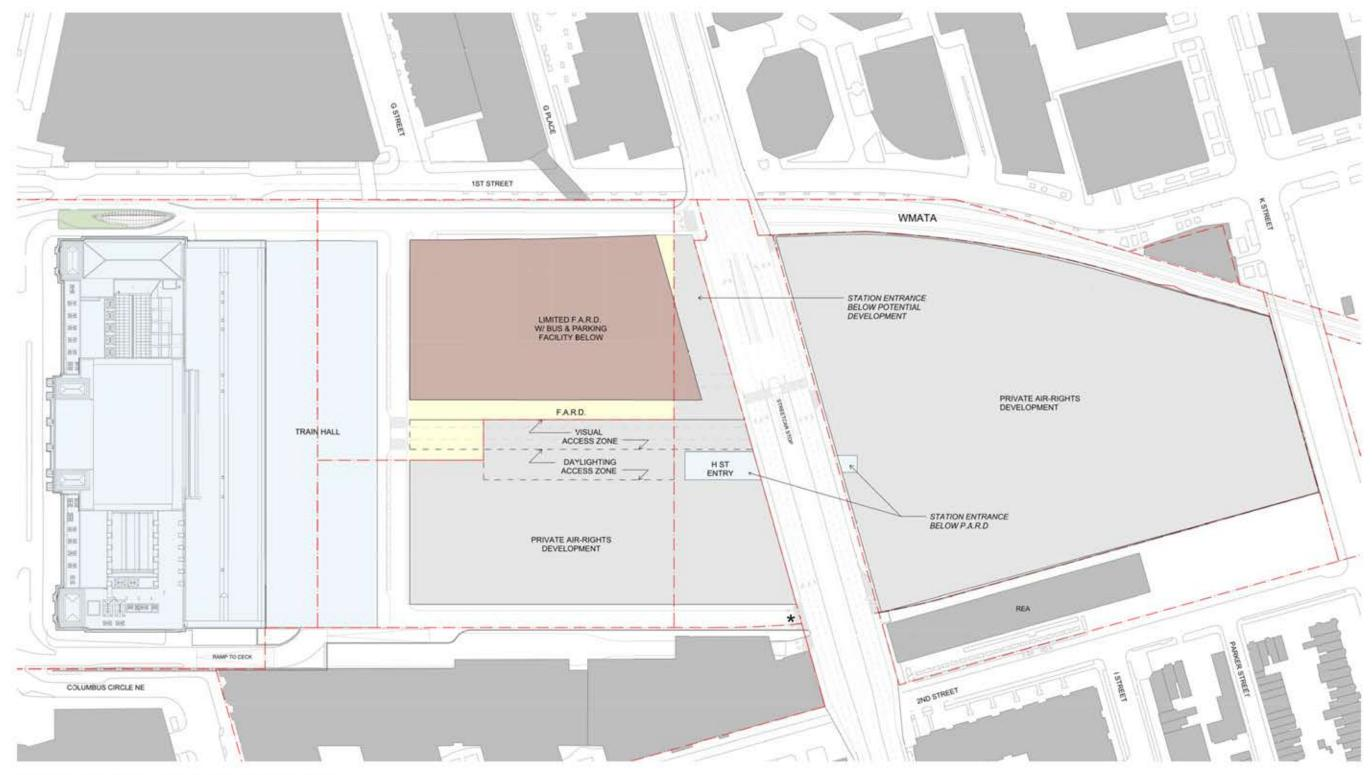




\*Southeast intersection configuration pending input from DDOT







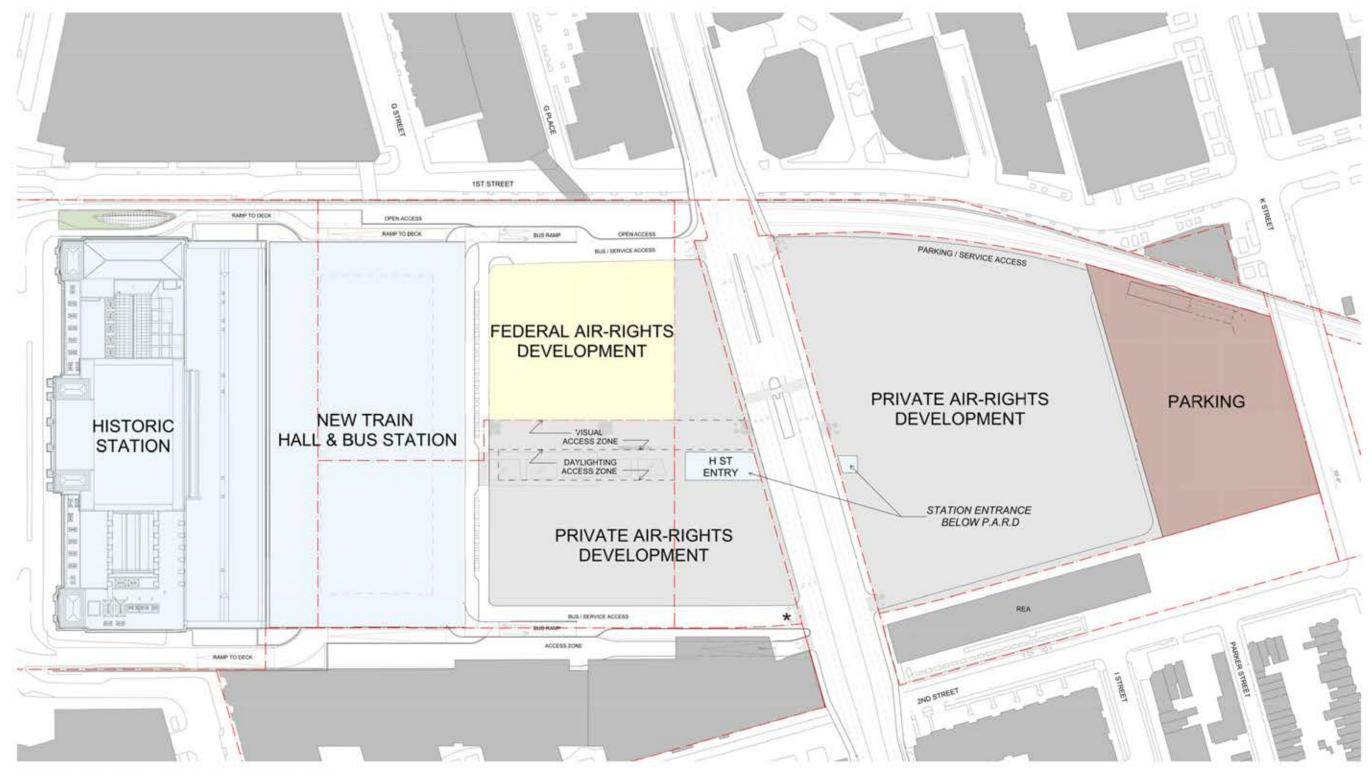
\*Southeast intersection configuration pending input from DDOT






DRAWING NO.

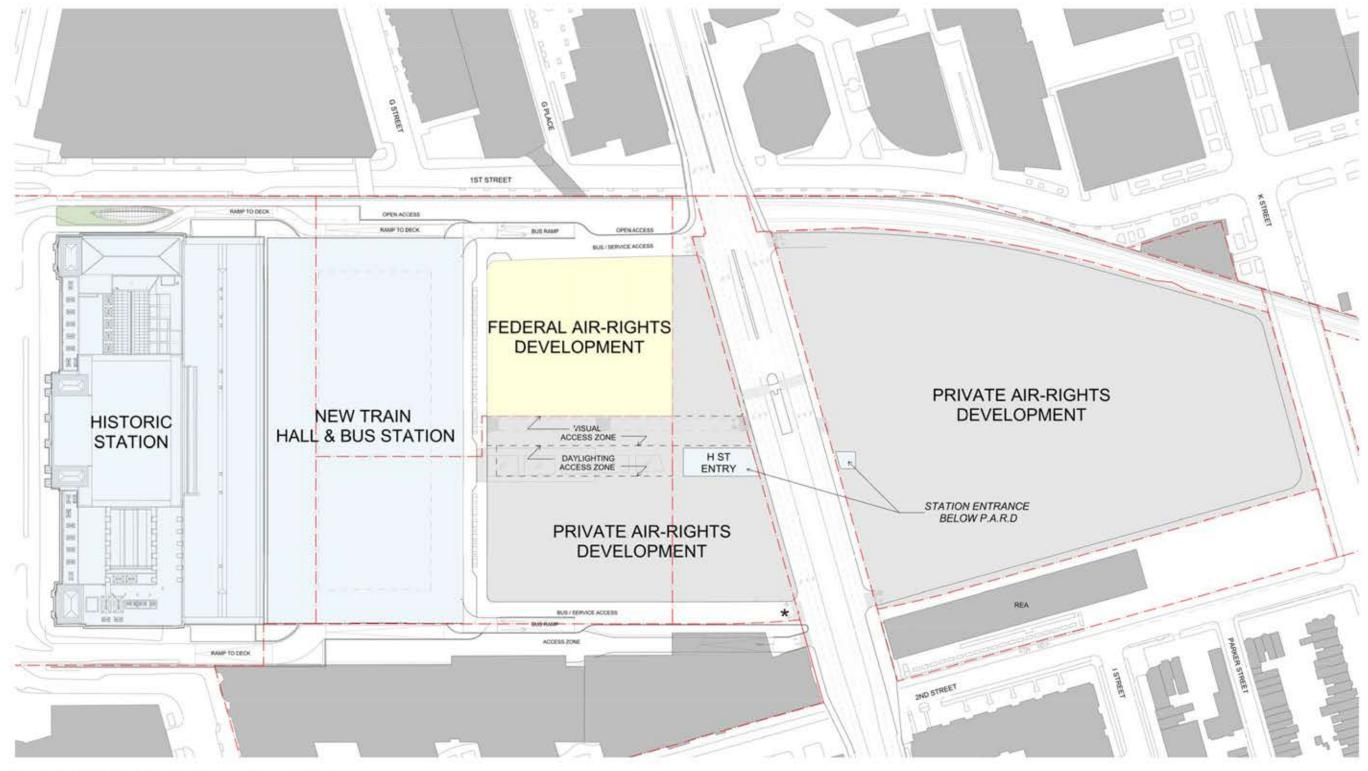
005




\*Southeast intersection configuration pending input from DDOT



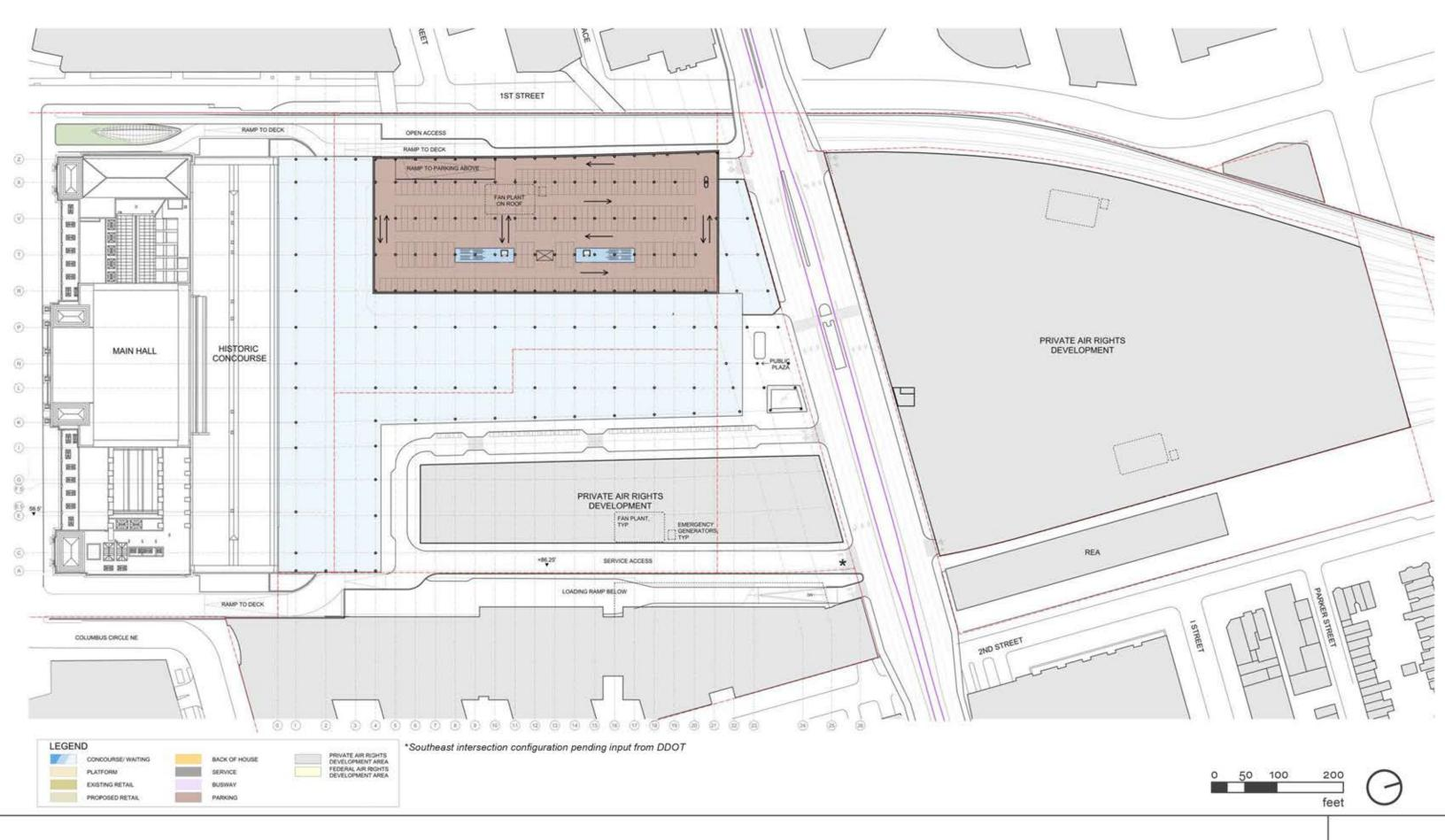


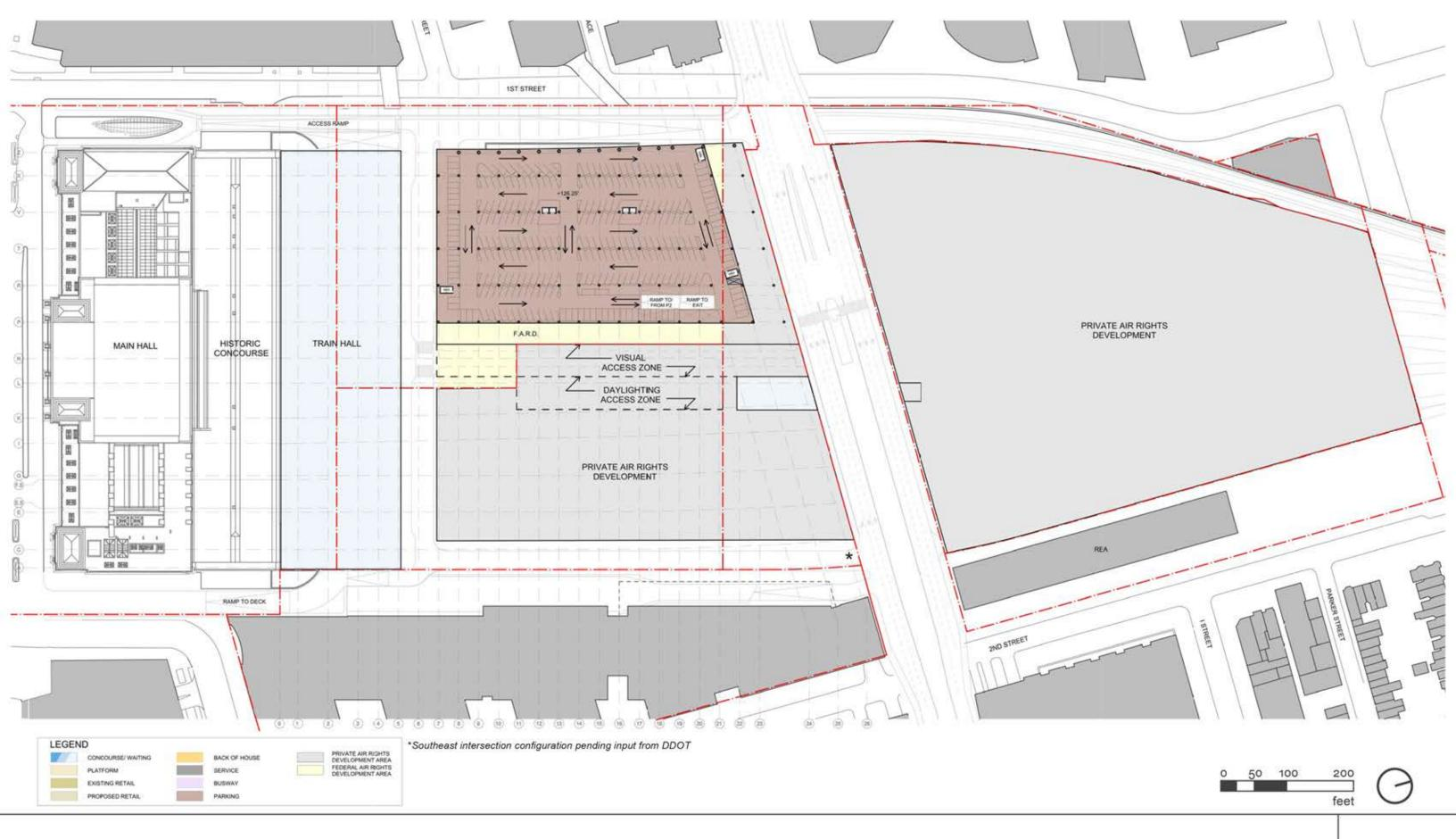


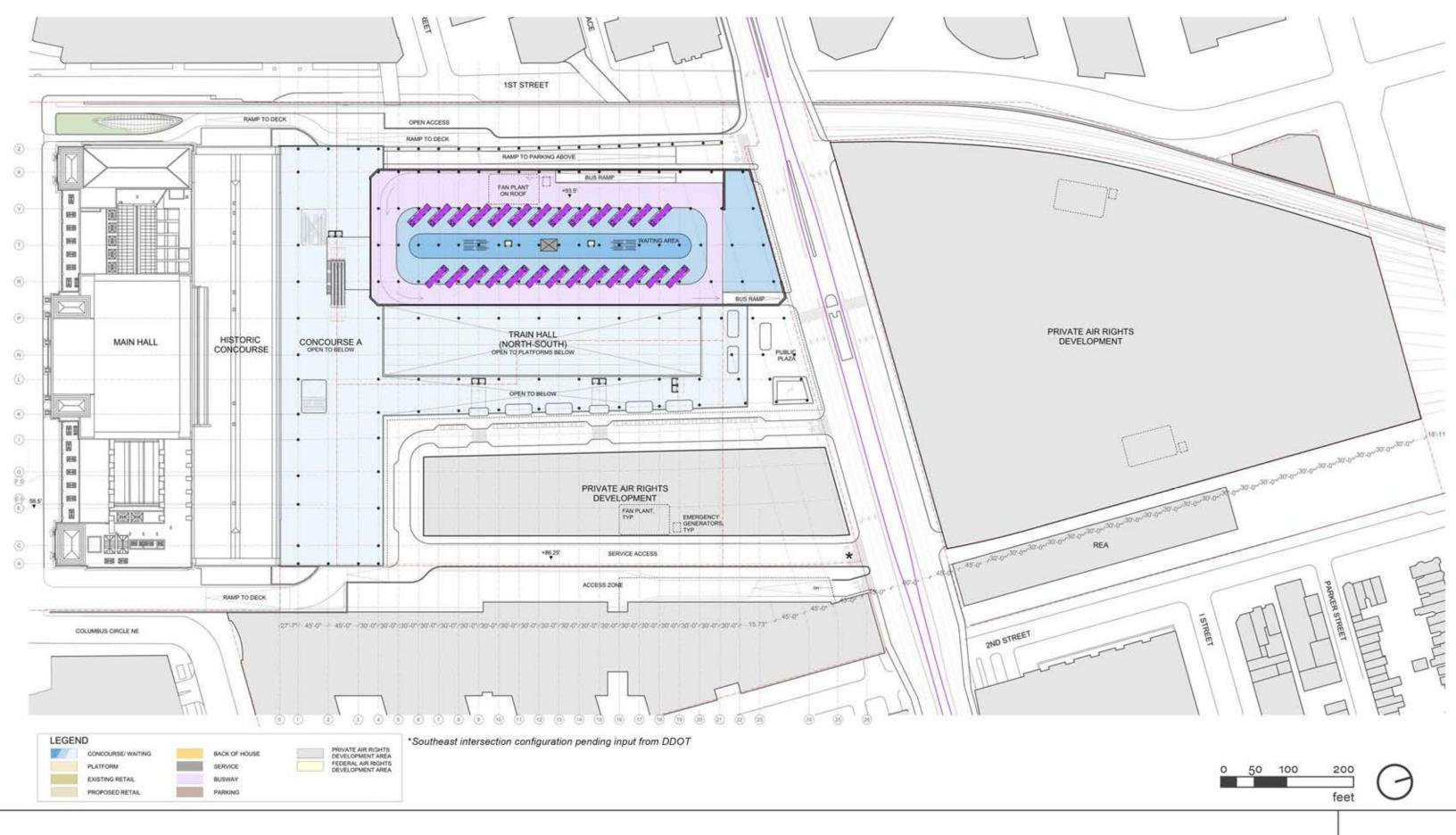
\*Southeast intersection configuration pending input from DDOT

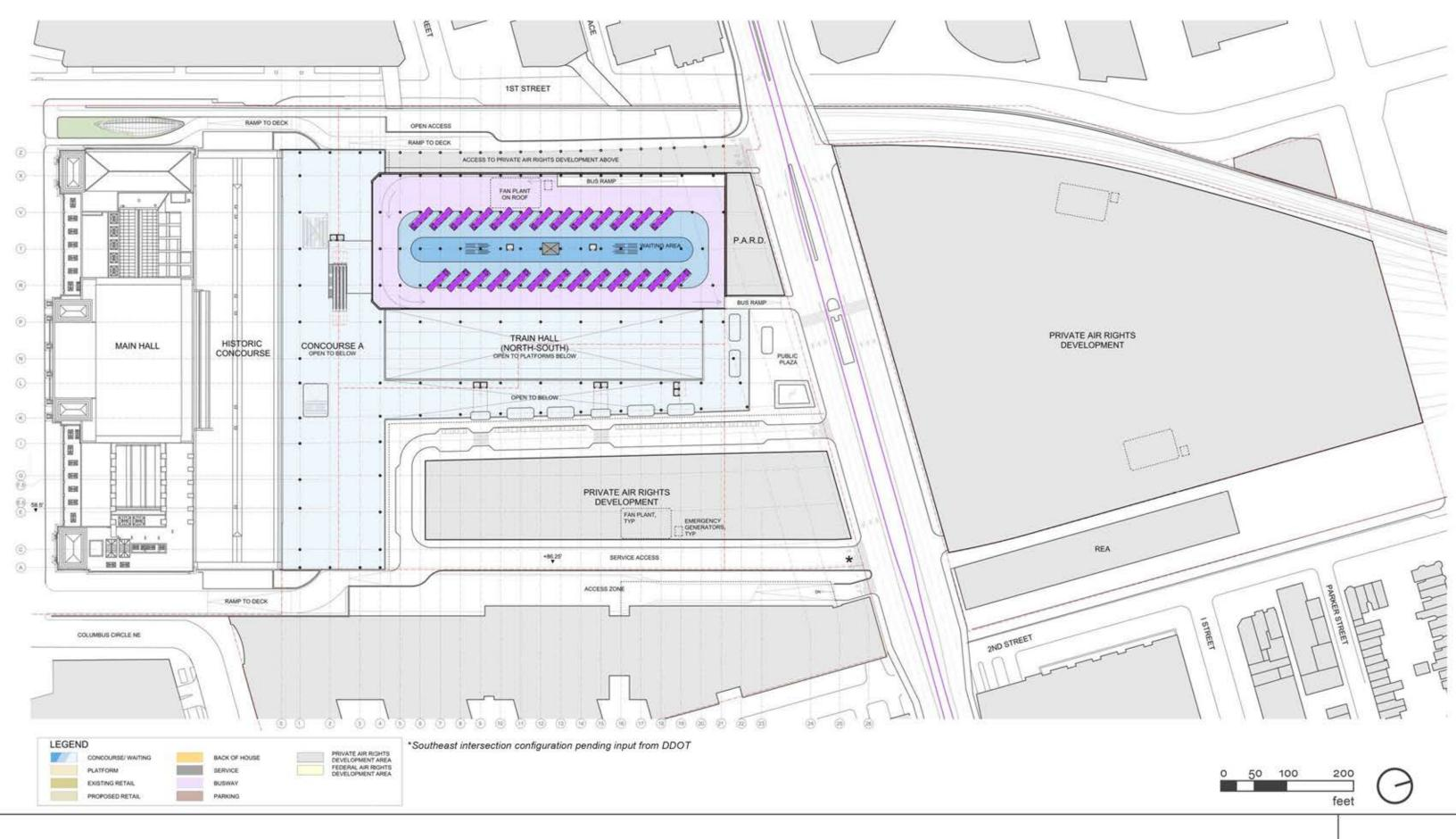


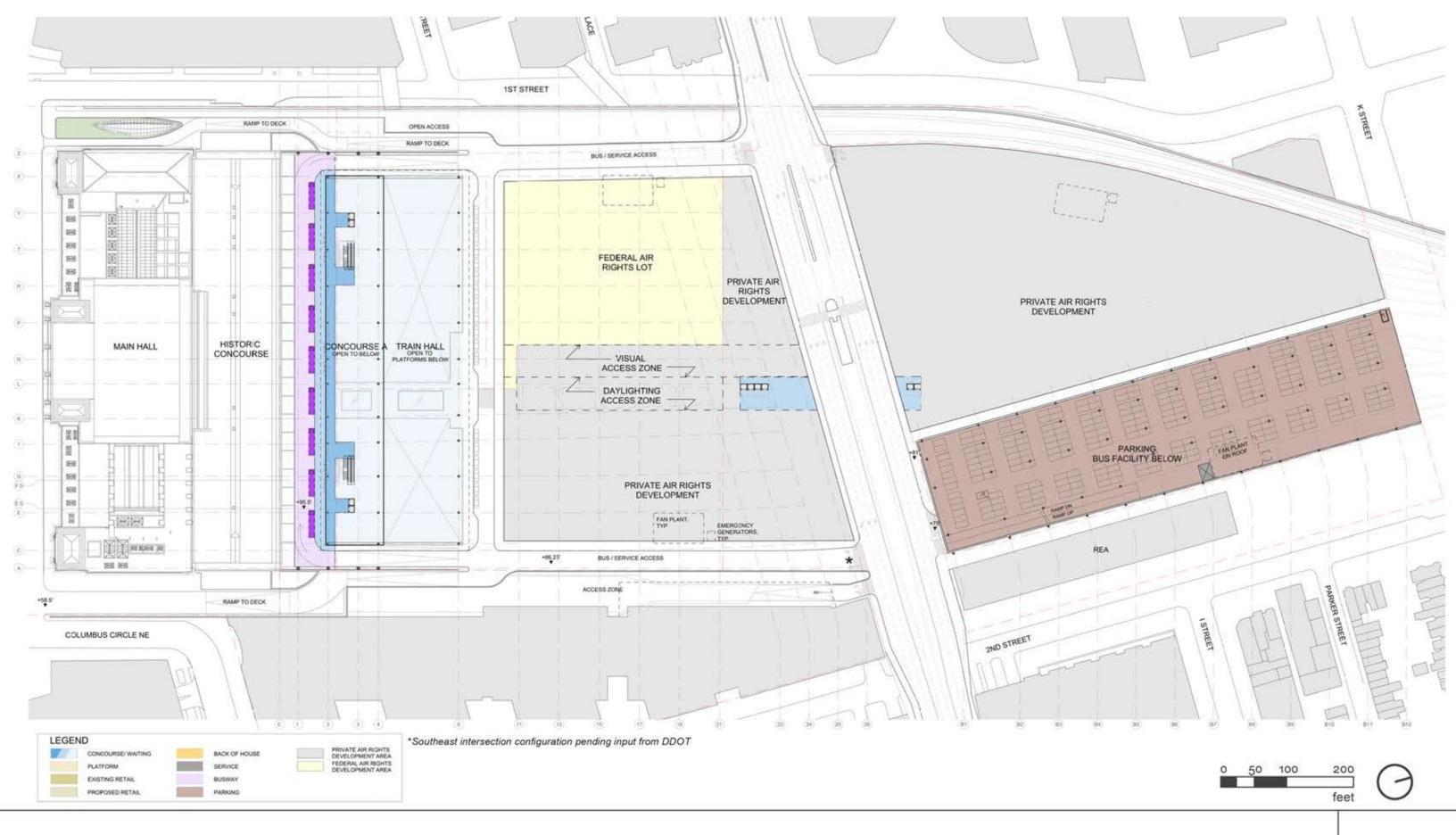


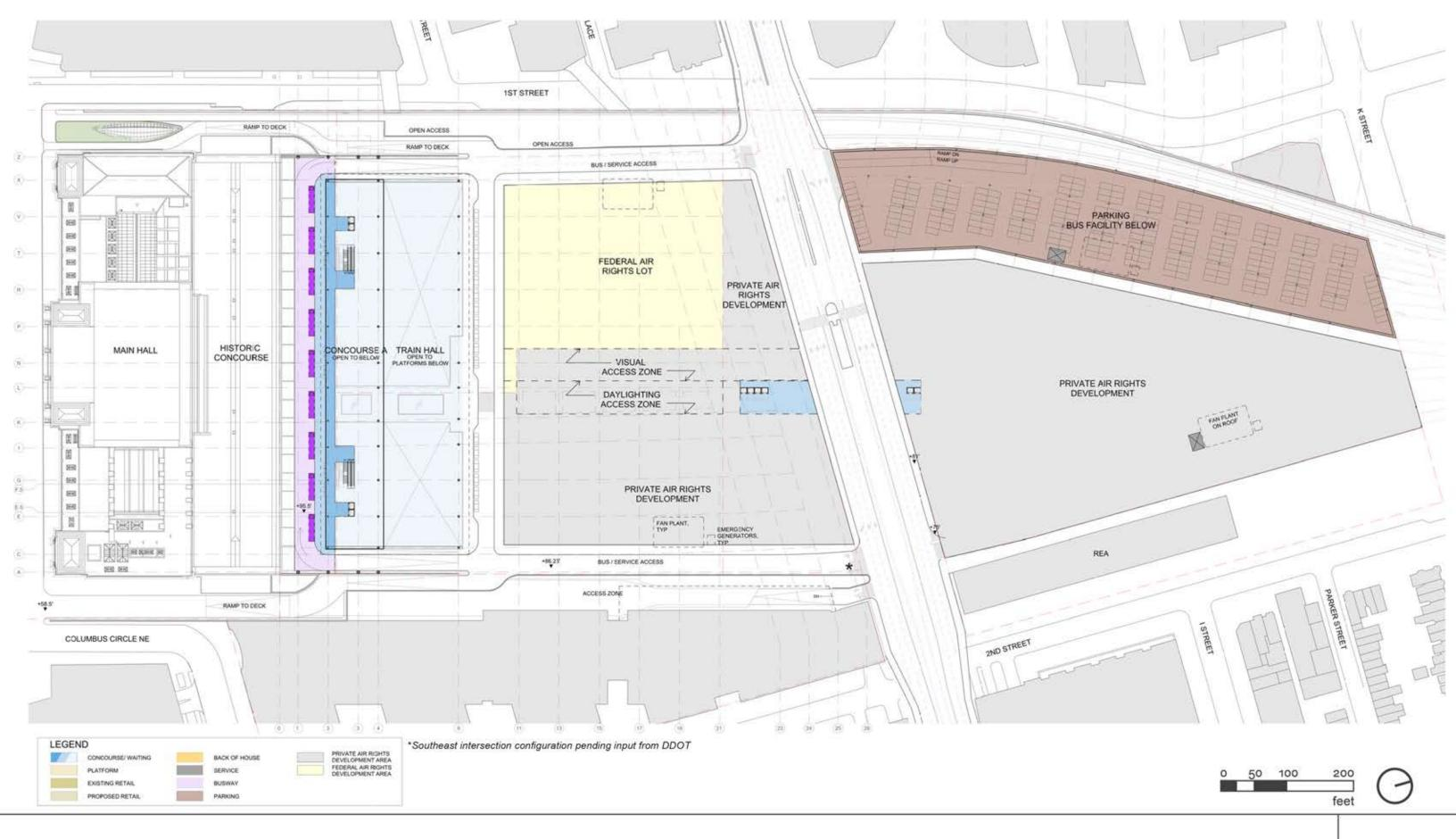


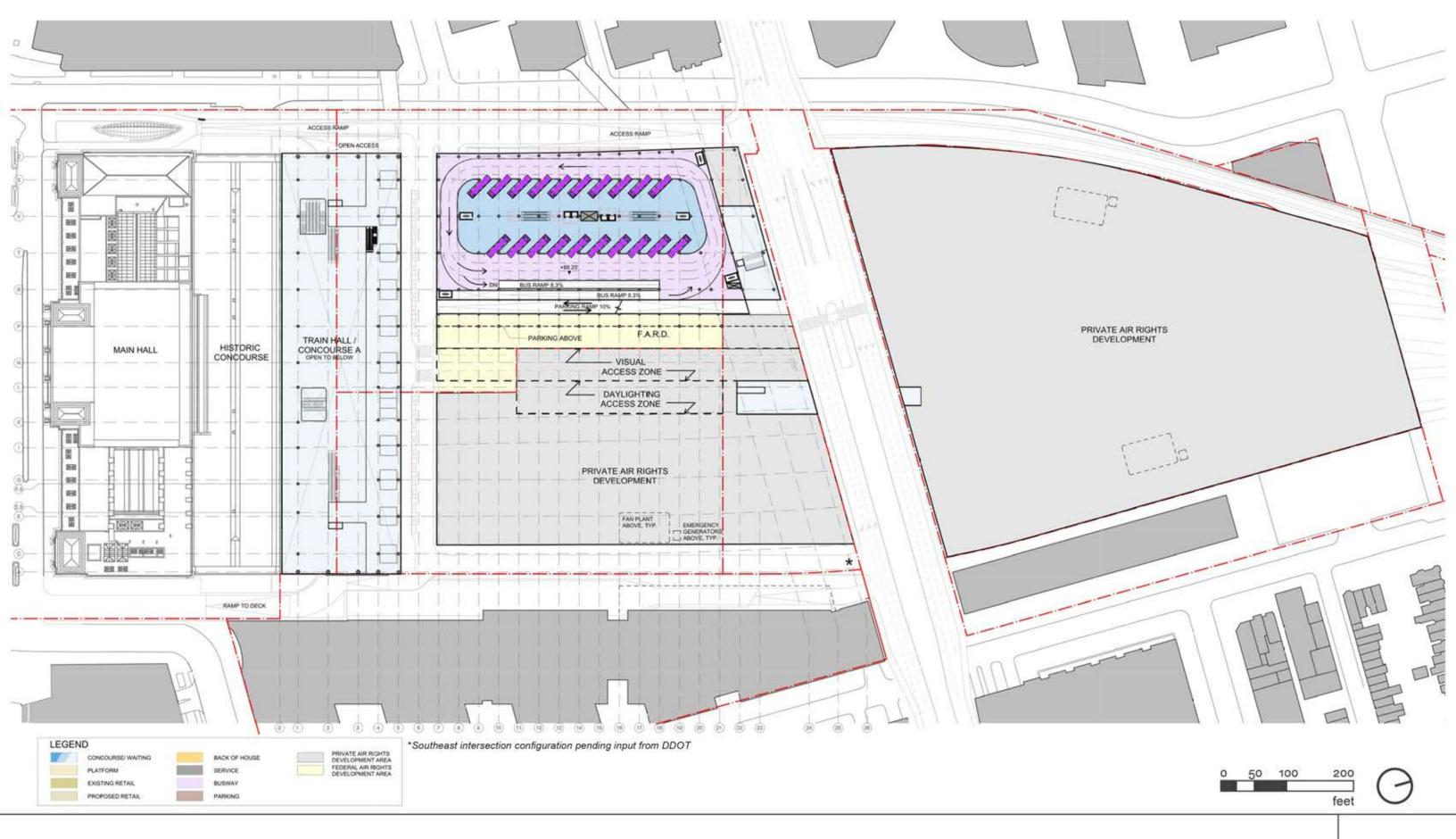


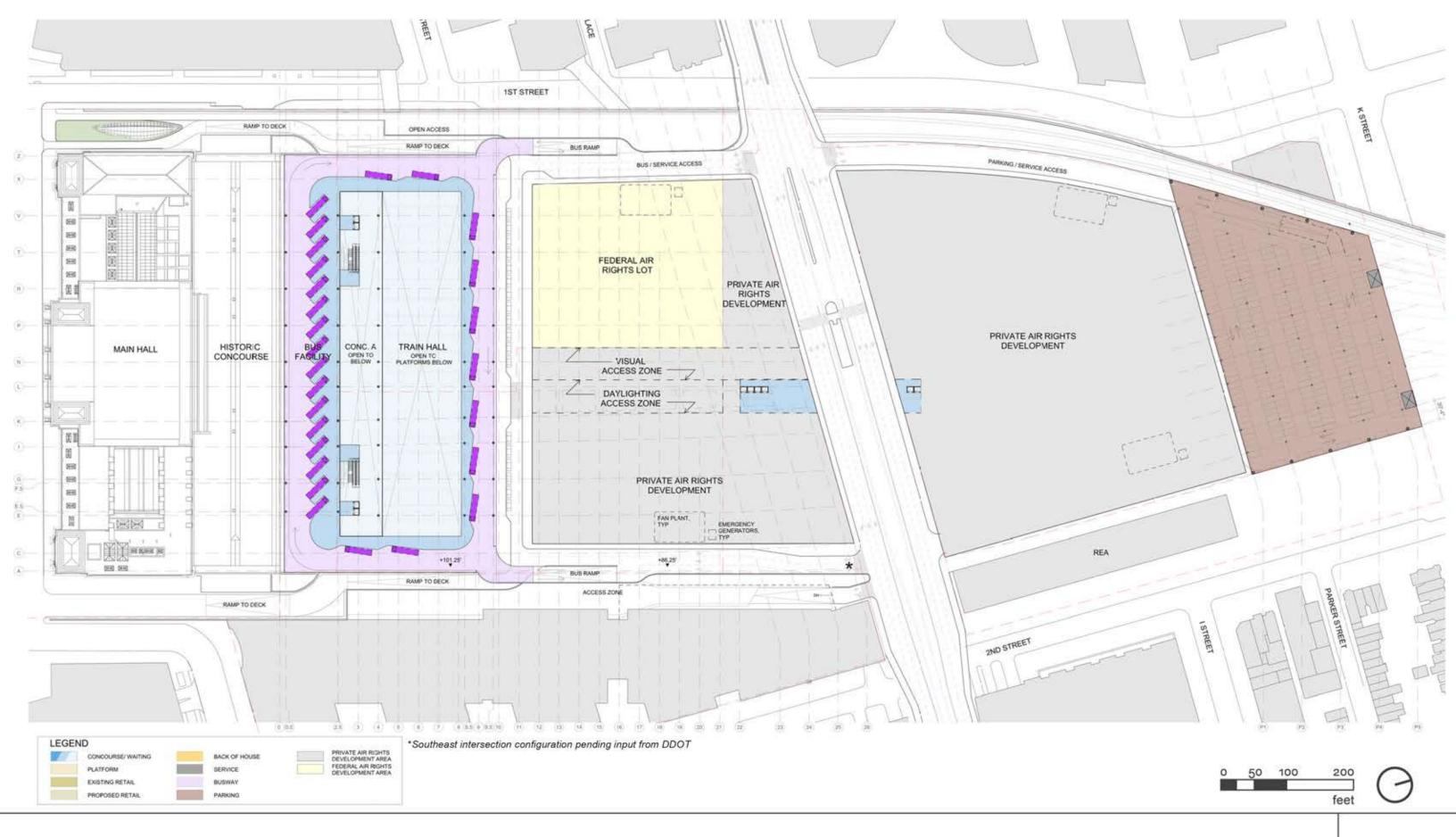


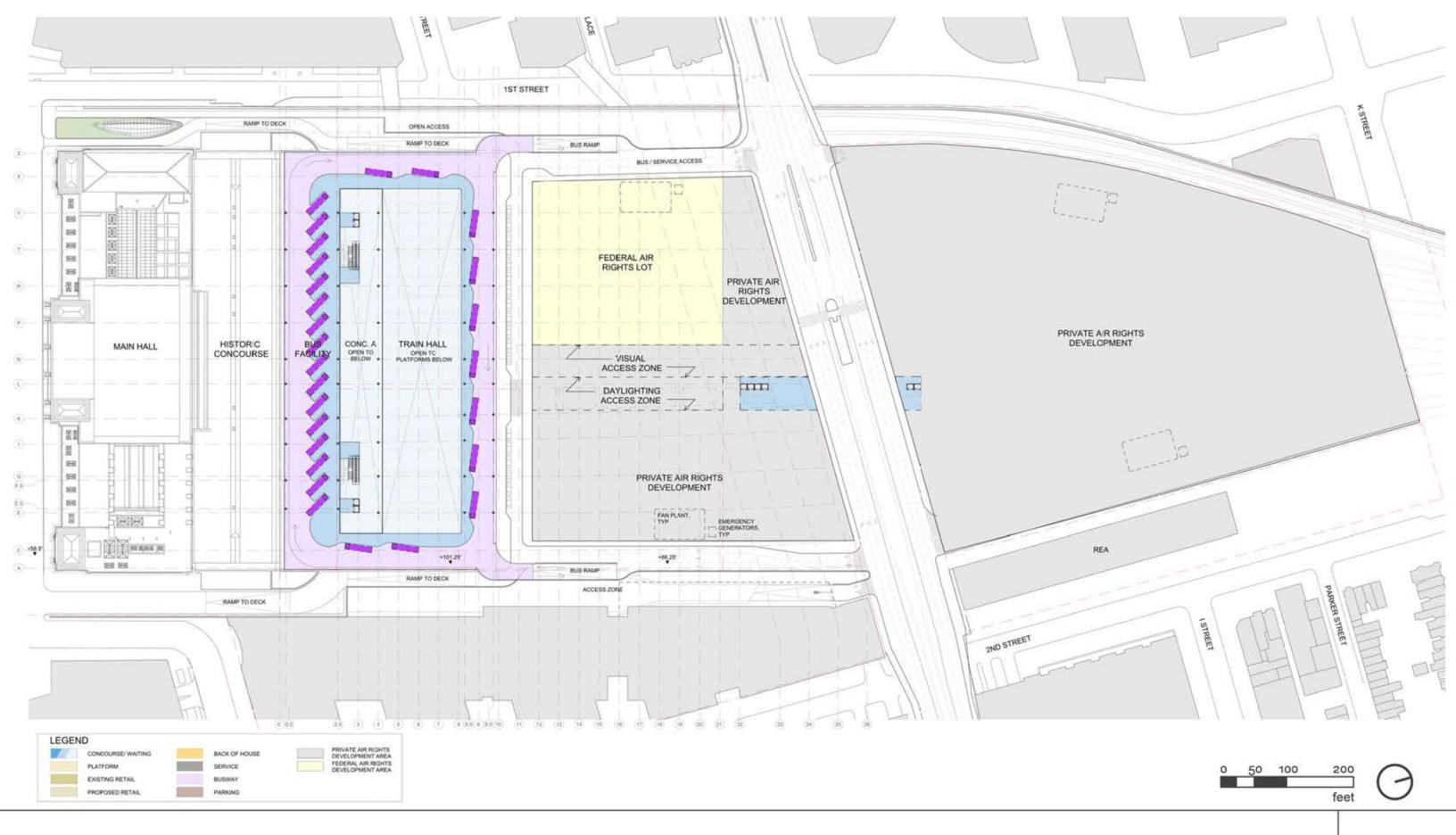


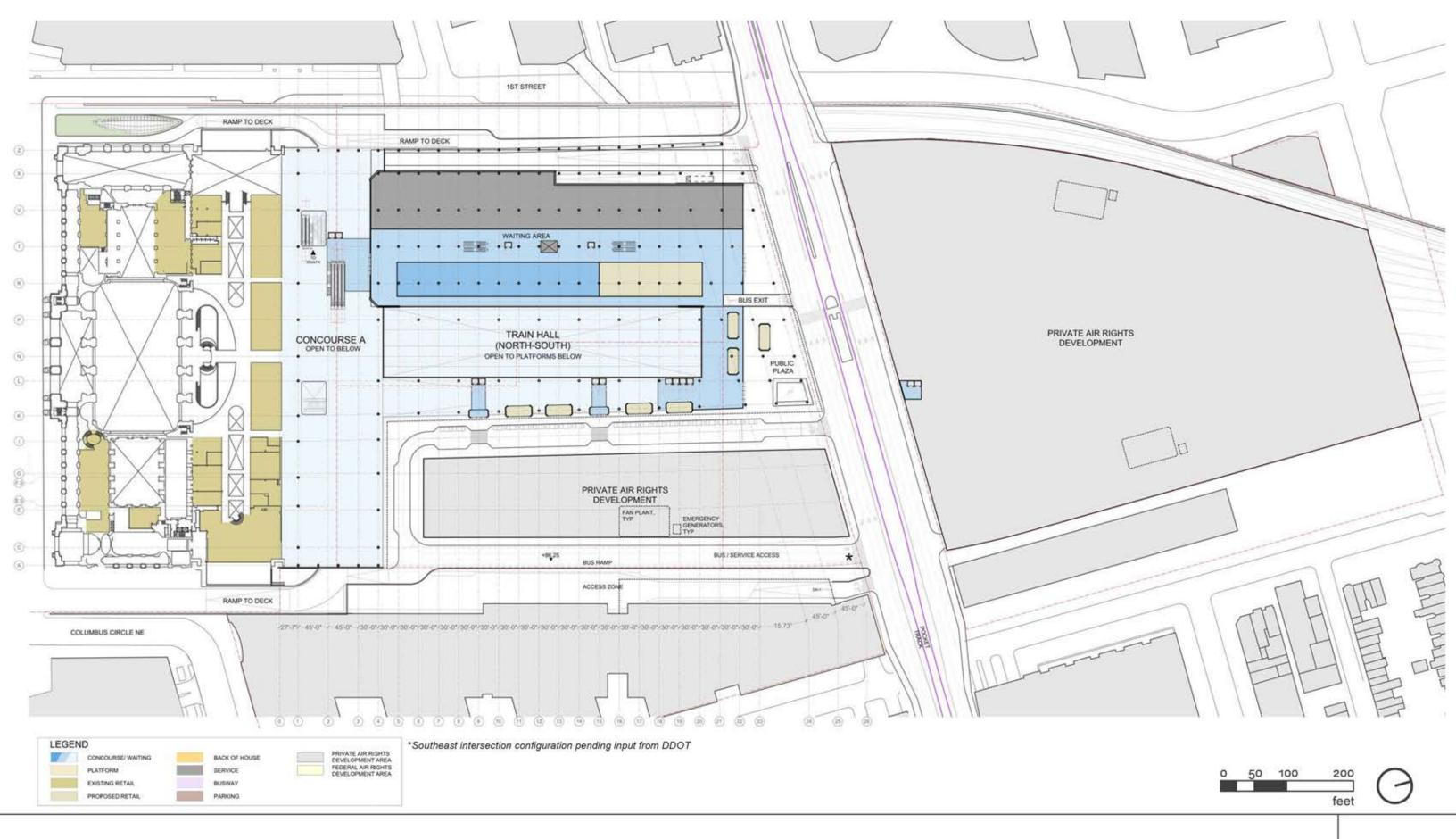


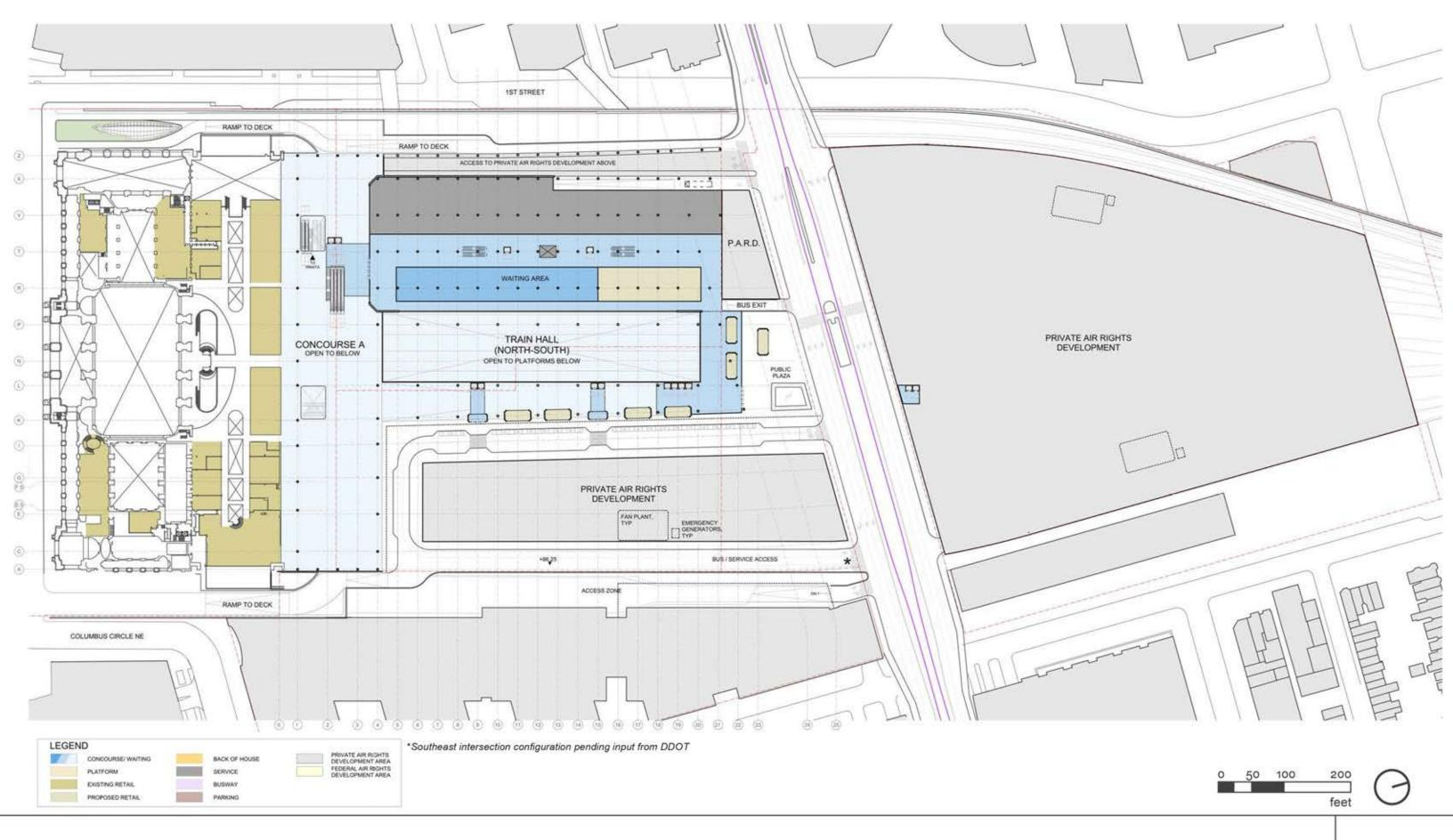


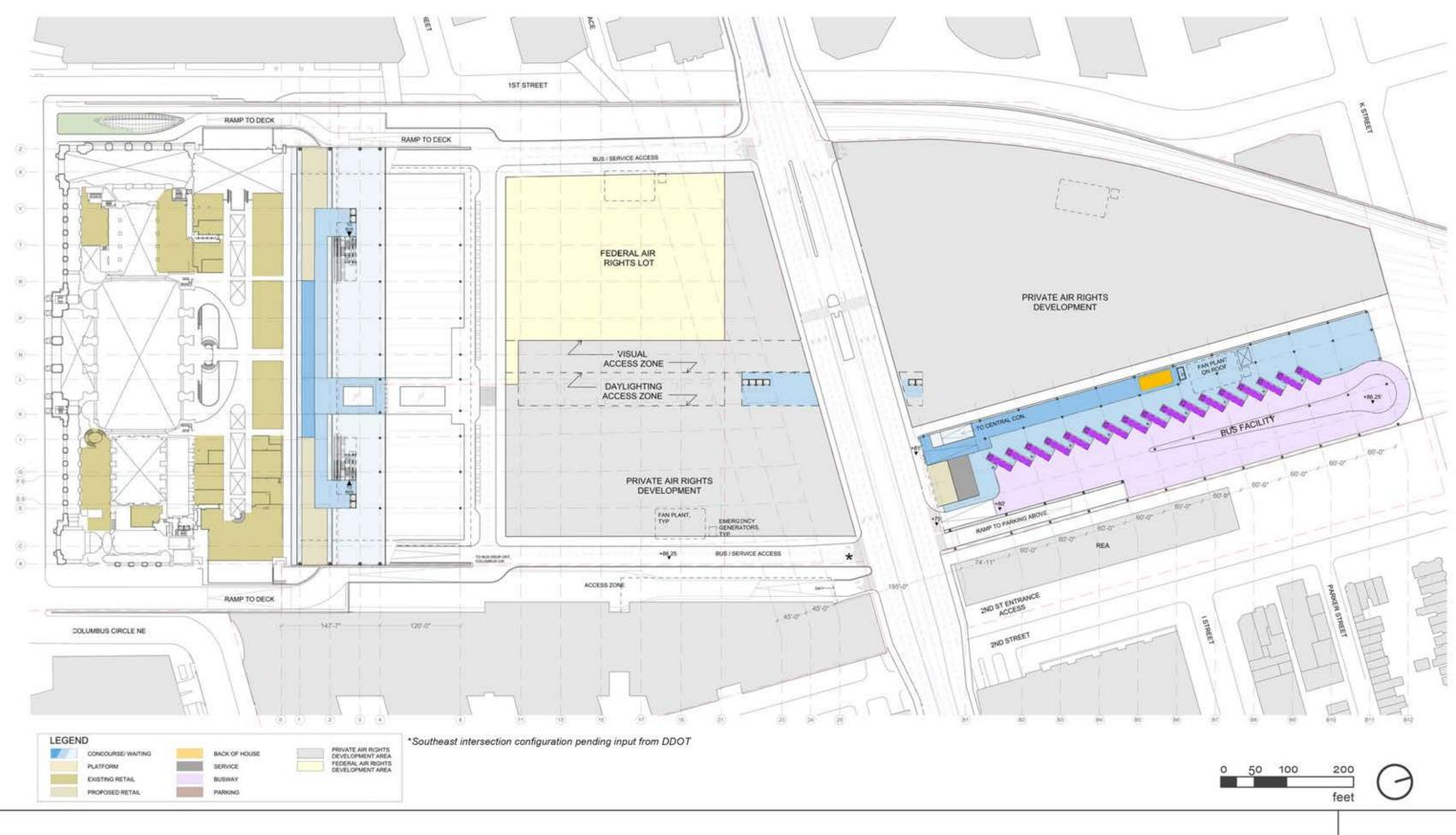


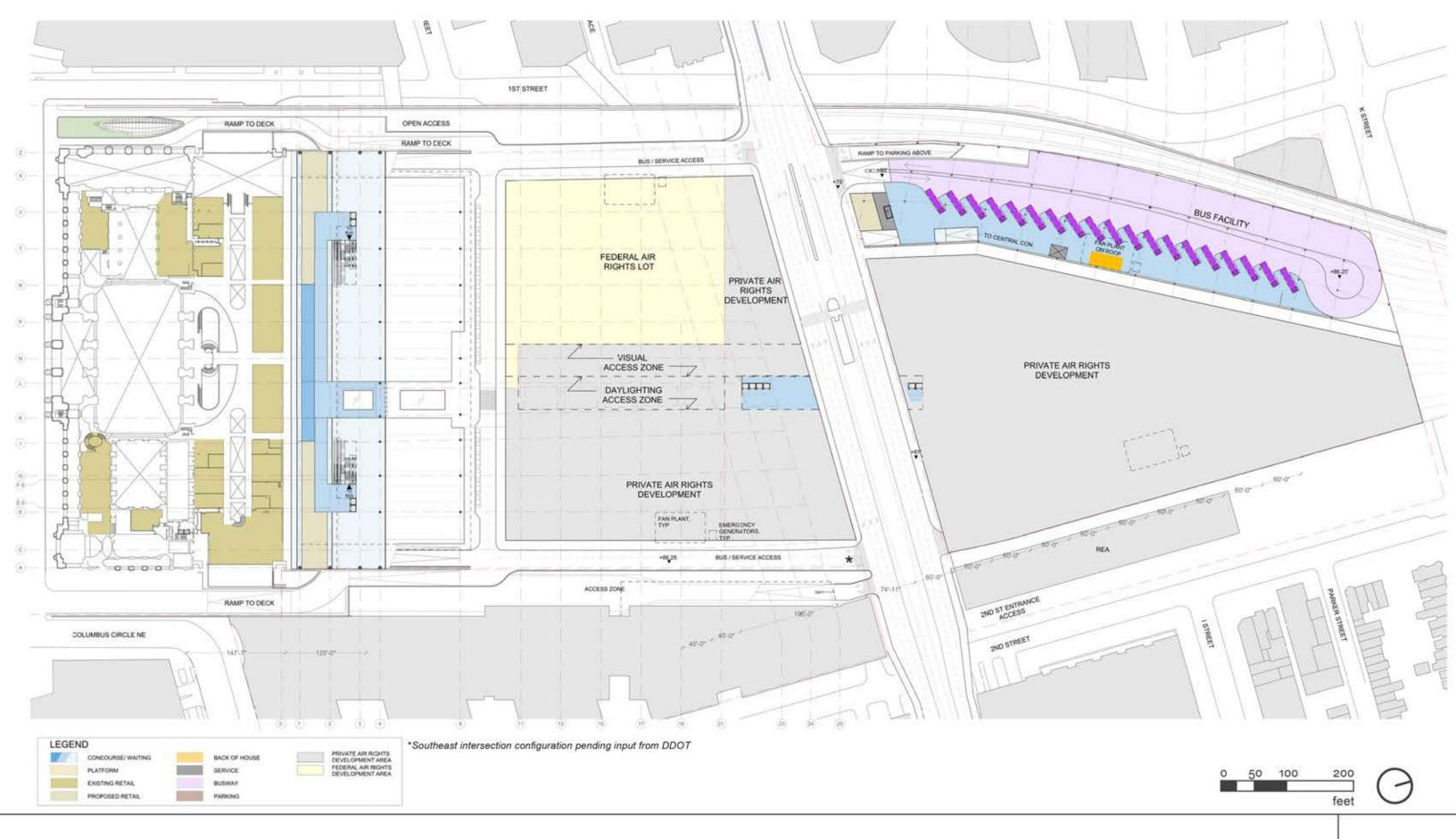


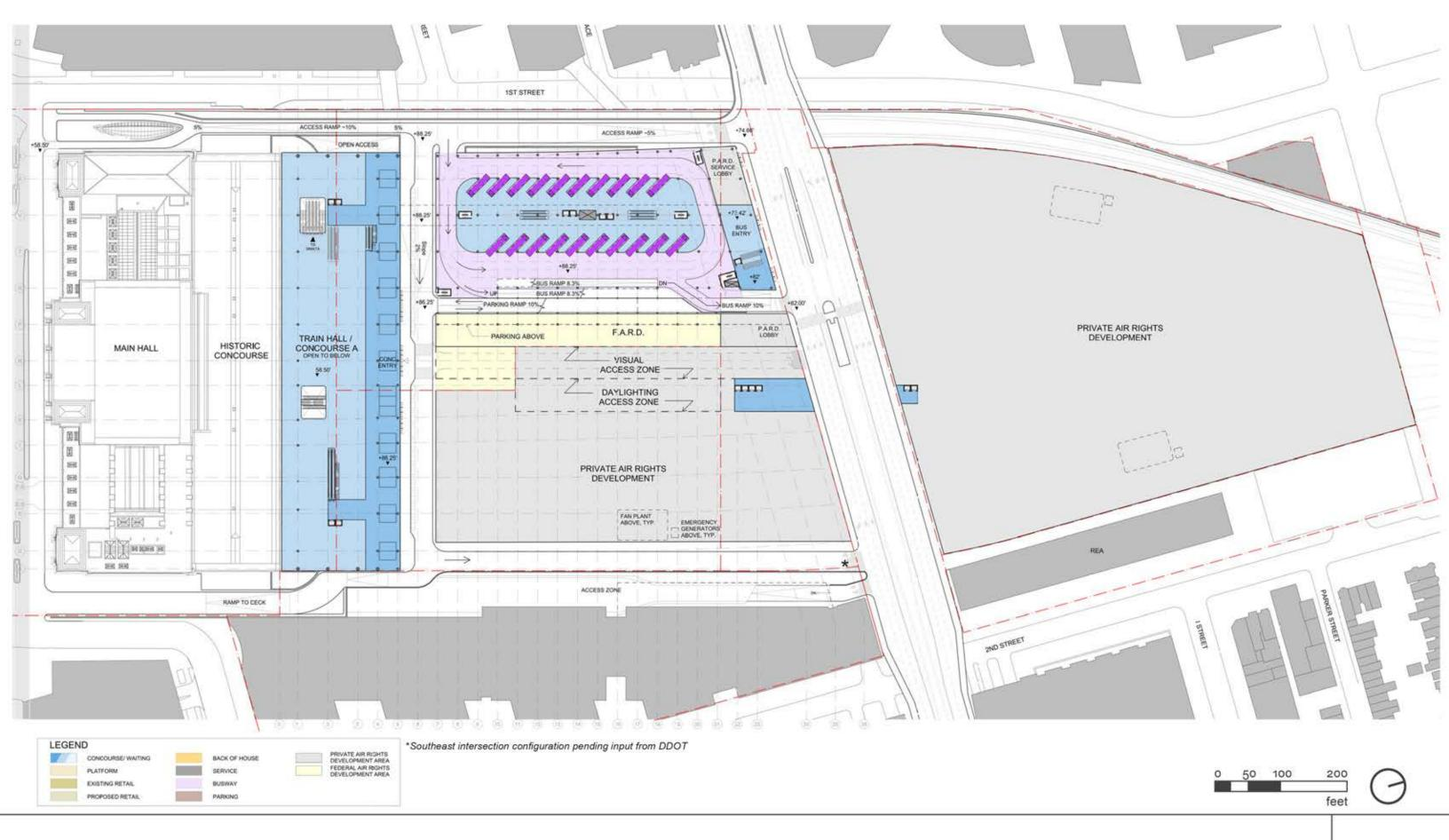


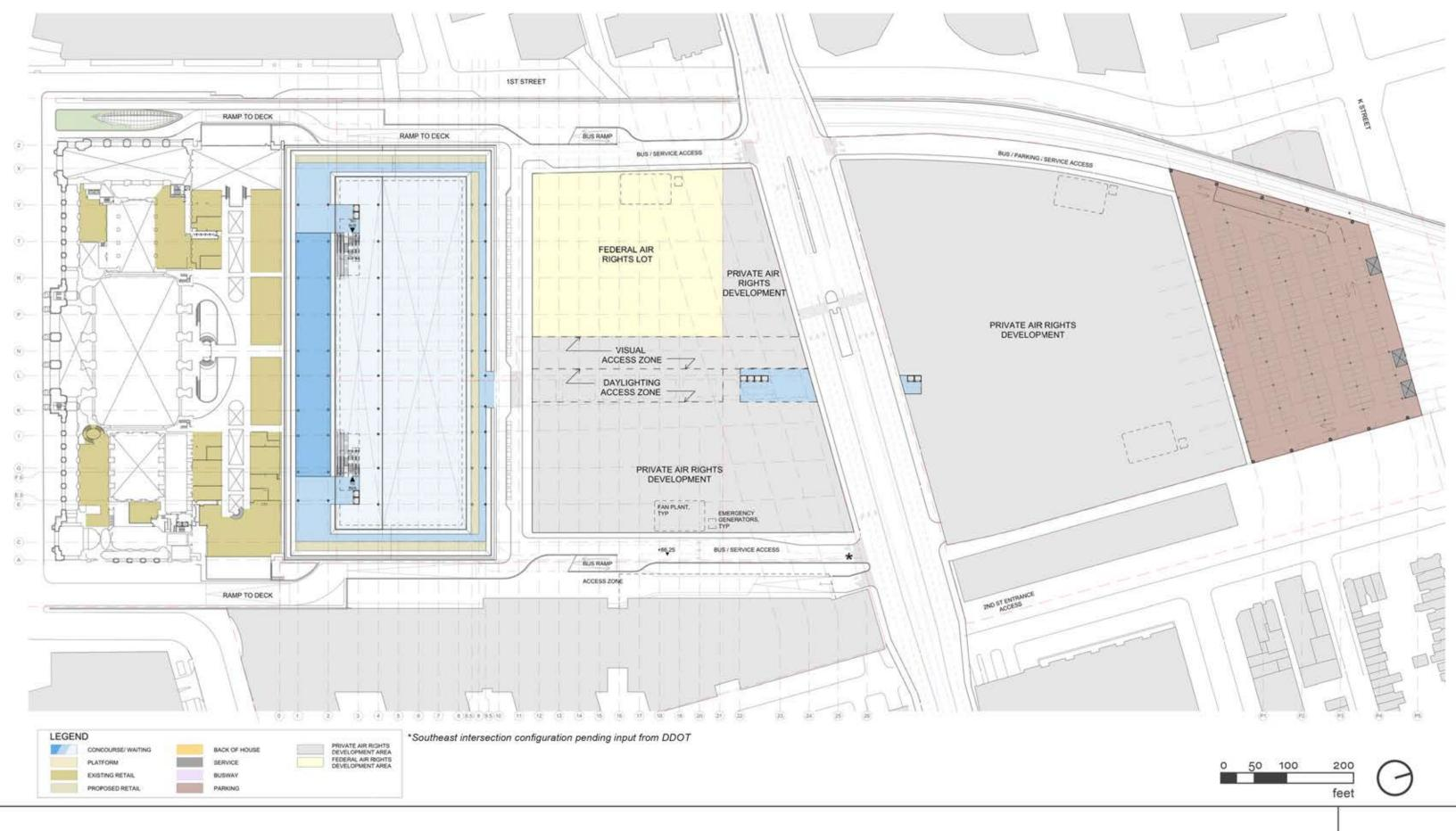


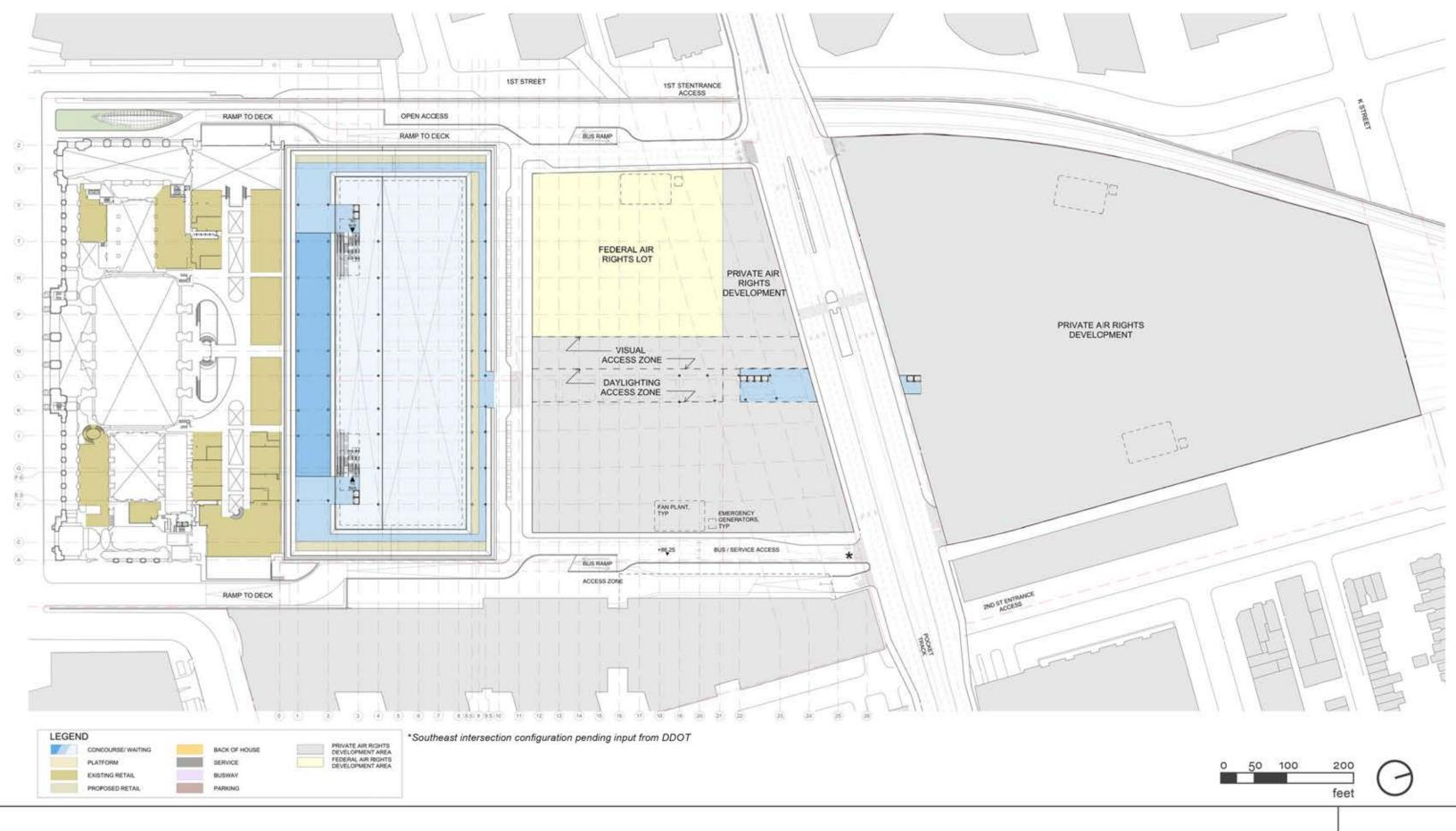


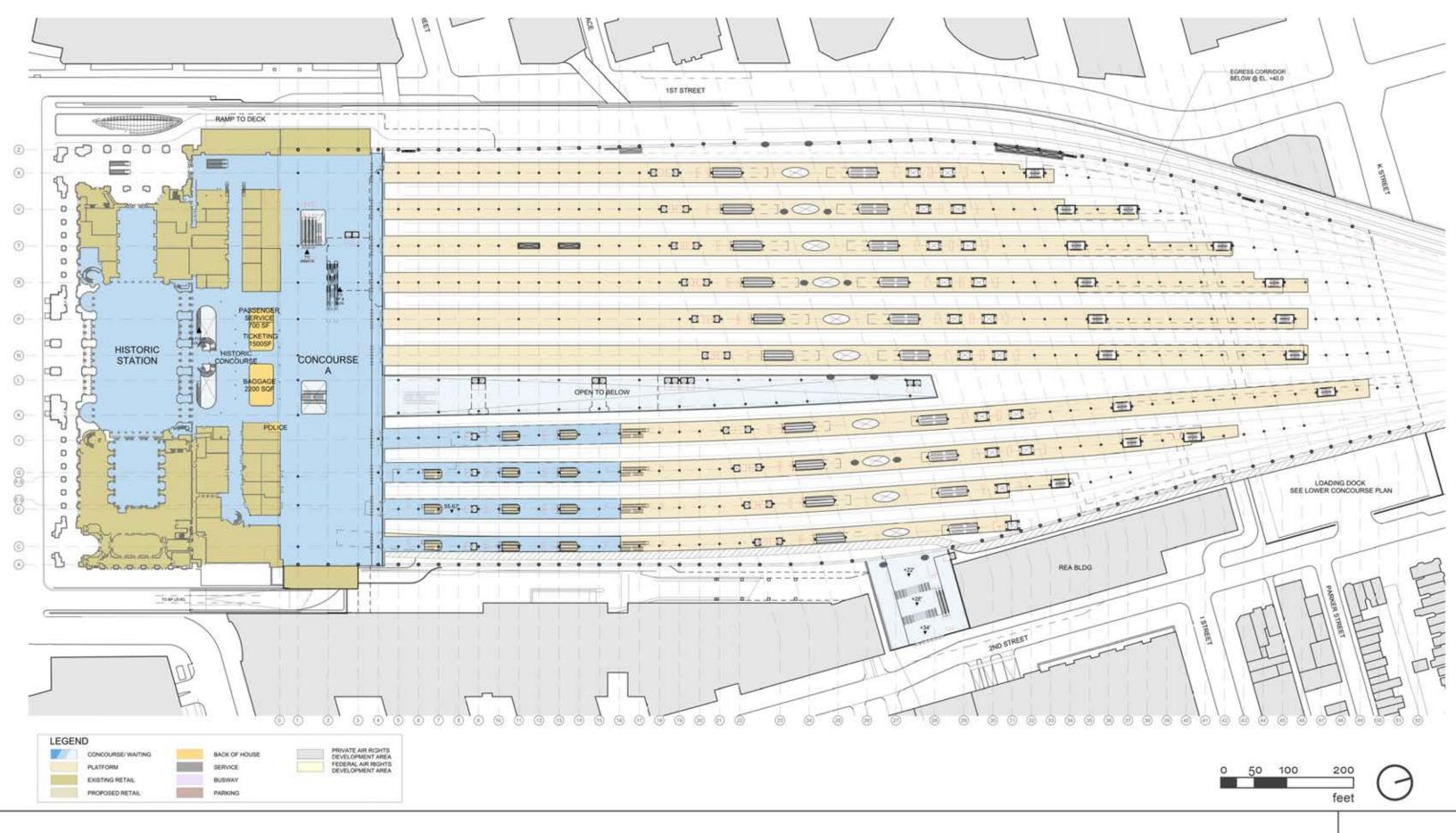


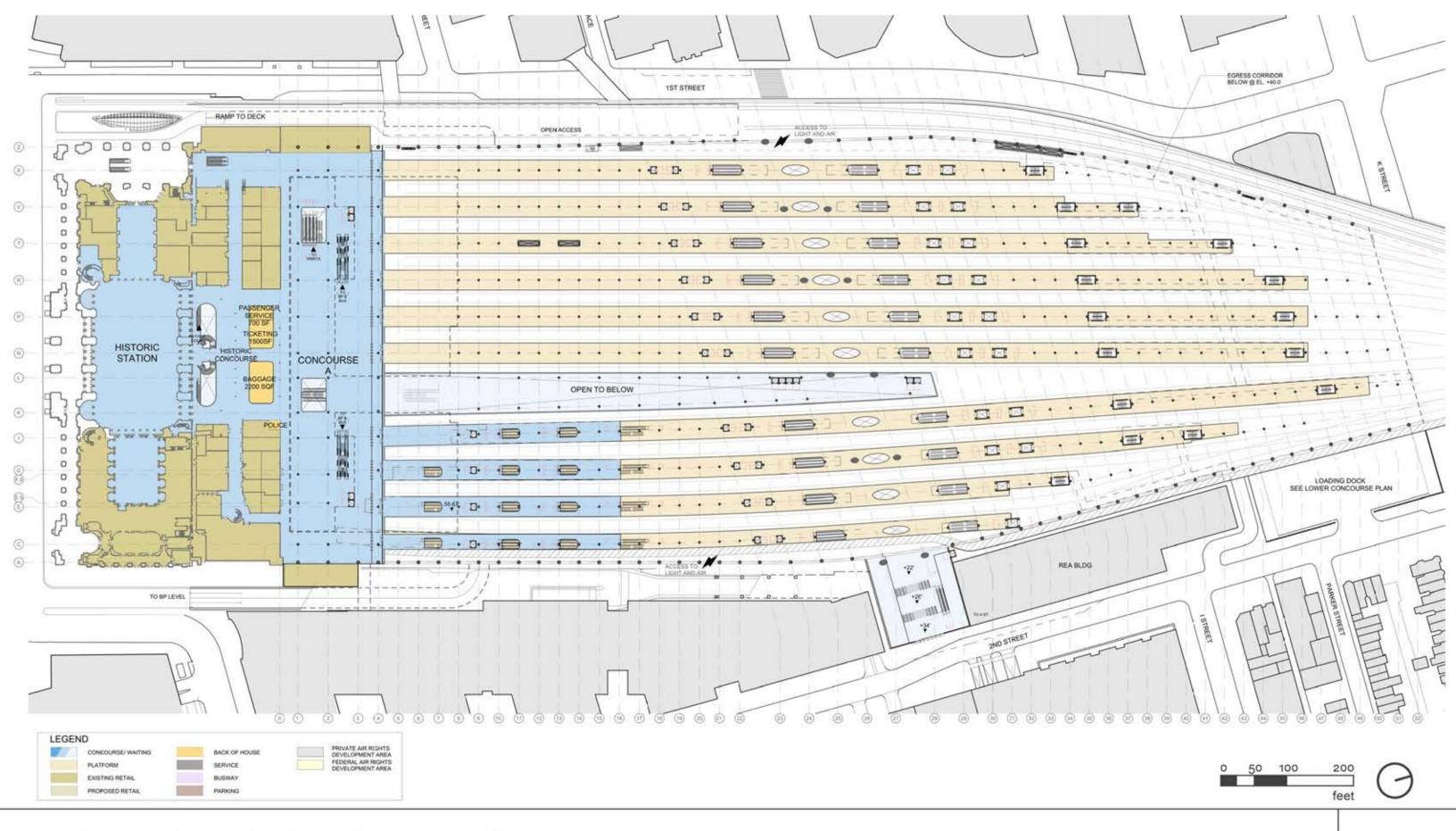










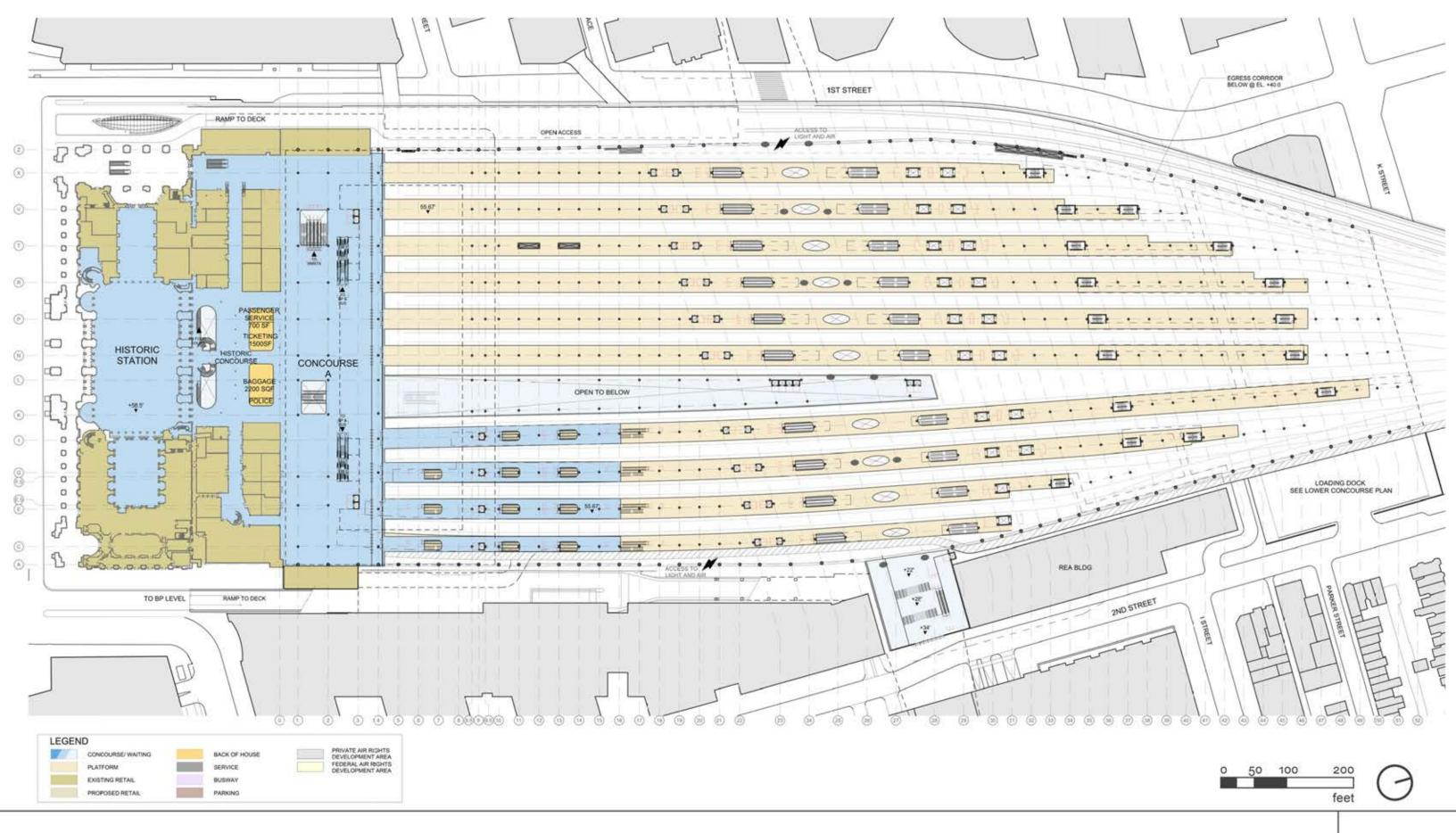


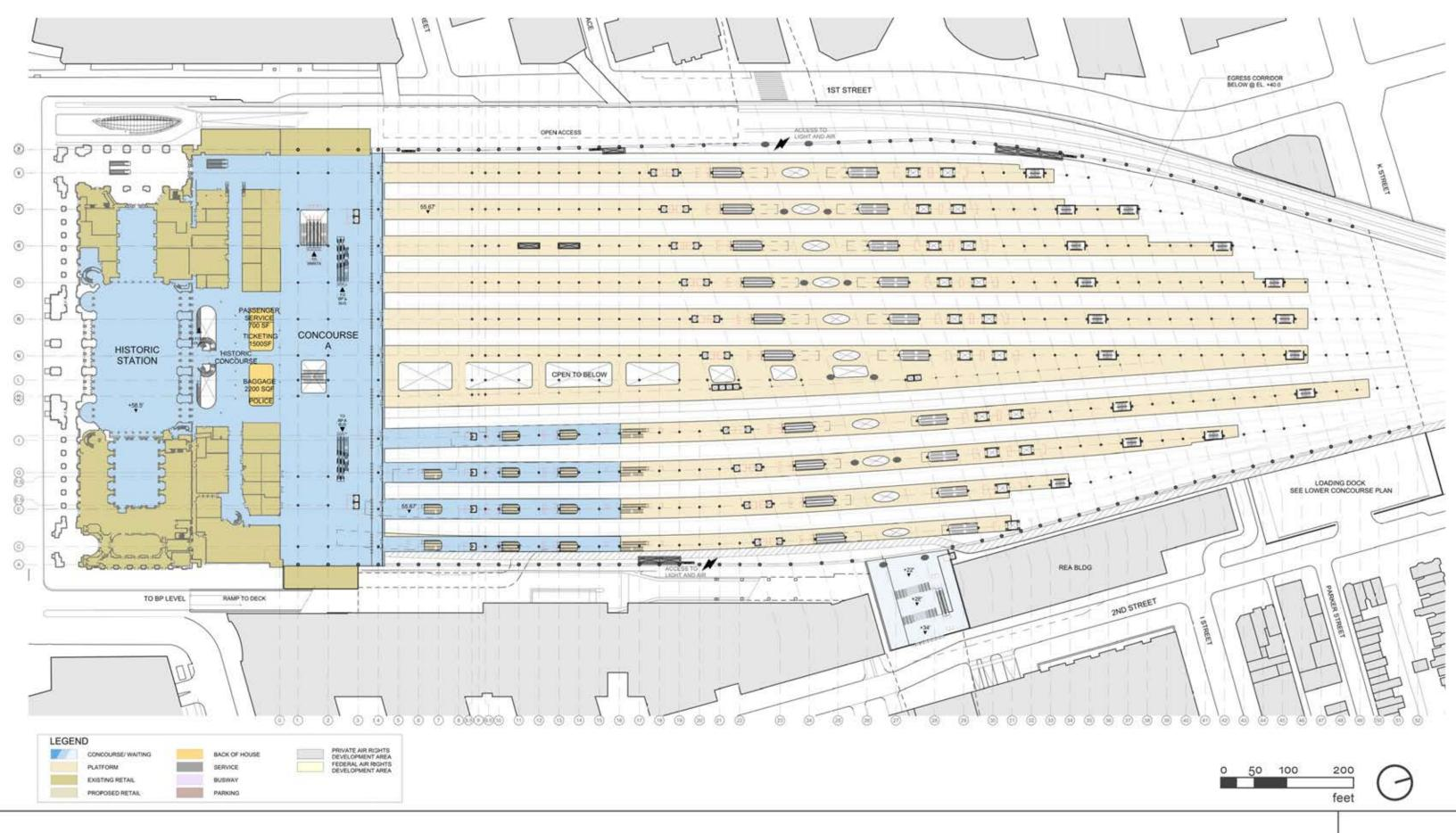
APPENDIX A-1: ALTERNATIVES REFINEMENT DRAWINGS JANUARY 2020

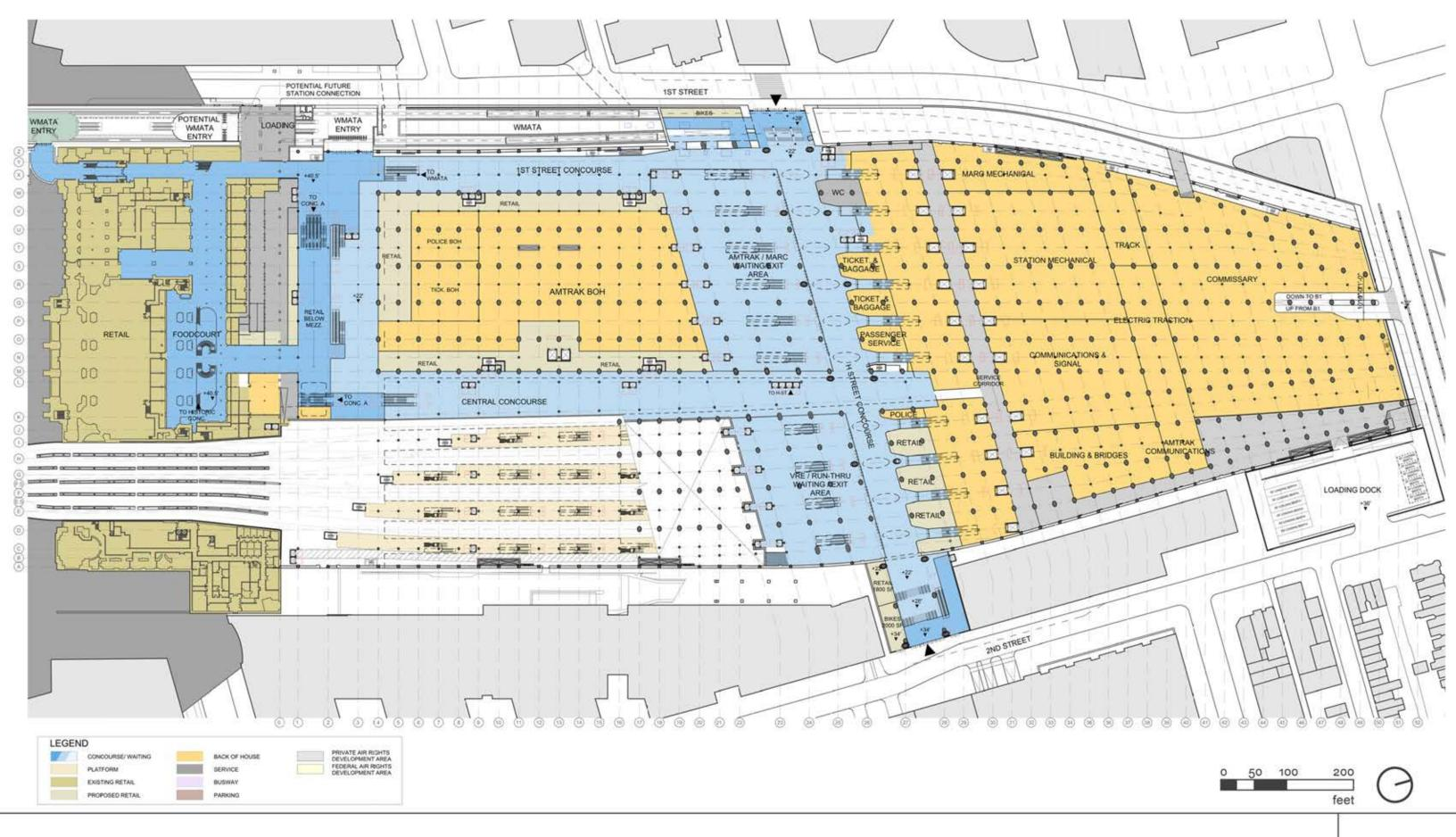
STATION MAIN / PLATFORM LEVEL PLAN - ALT C
TI OPTION 14 - BUS ON NORTH-EAST WITH E-W TRAIN HALL SOUTH OF H STREET

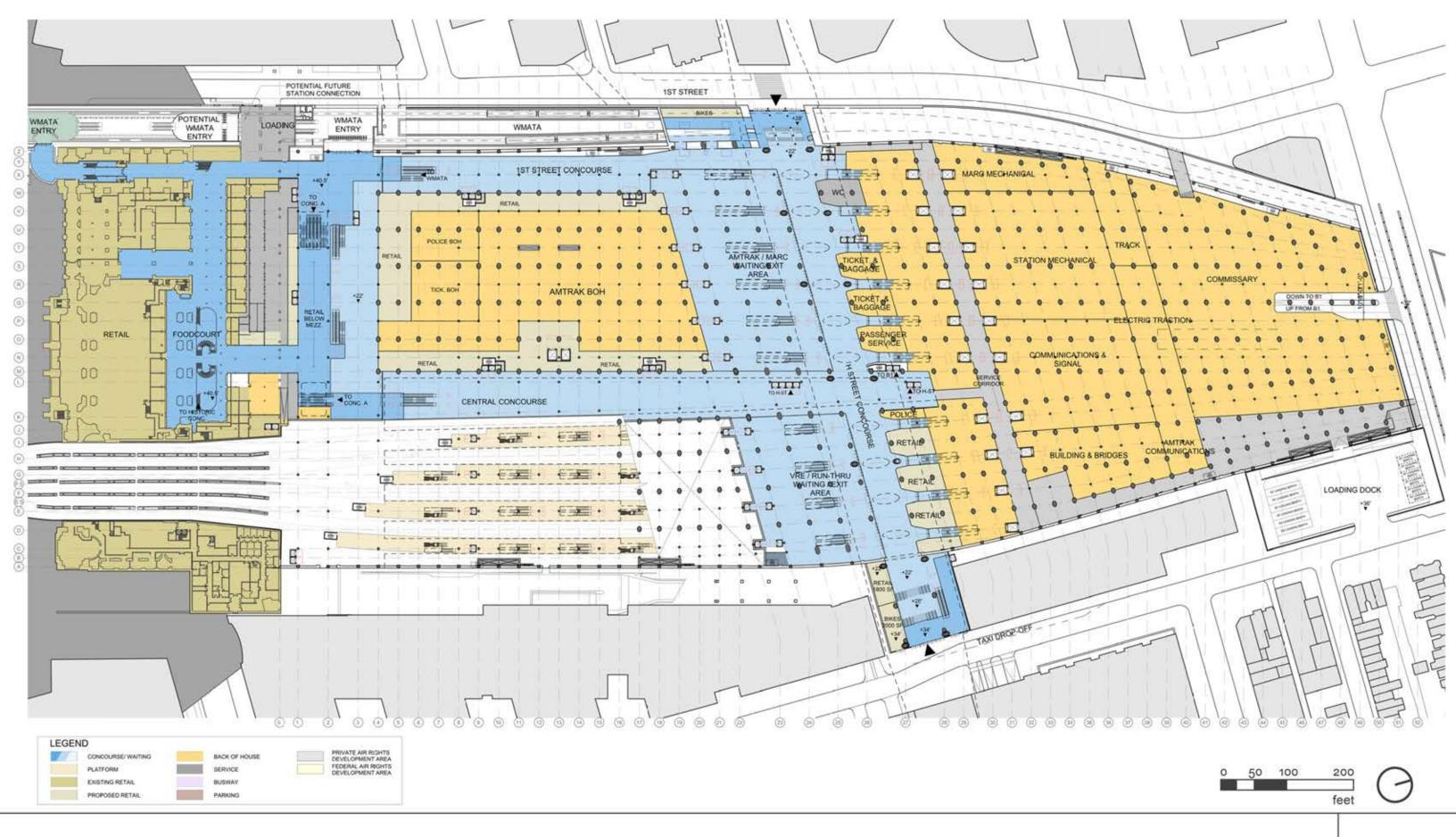
DRAWING NO.

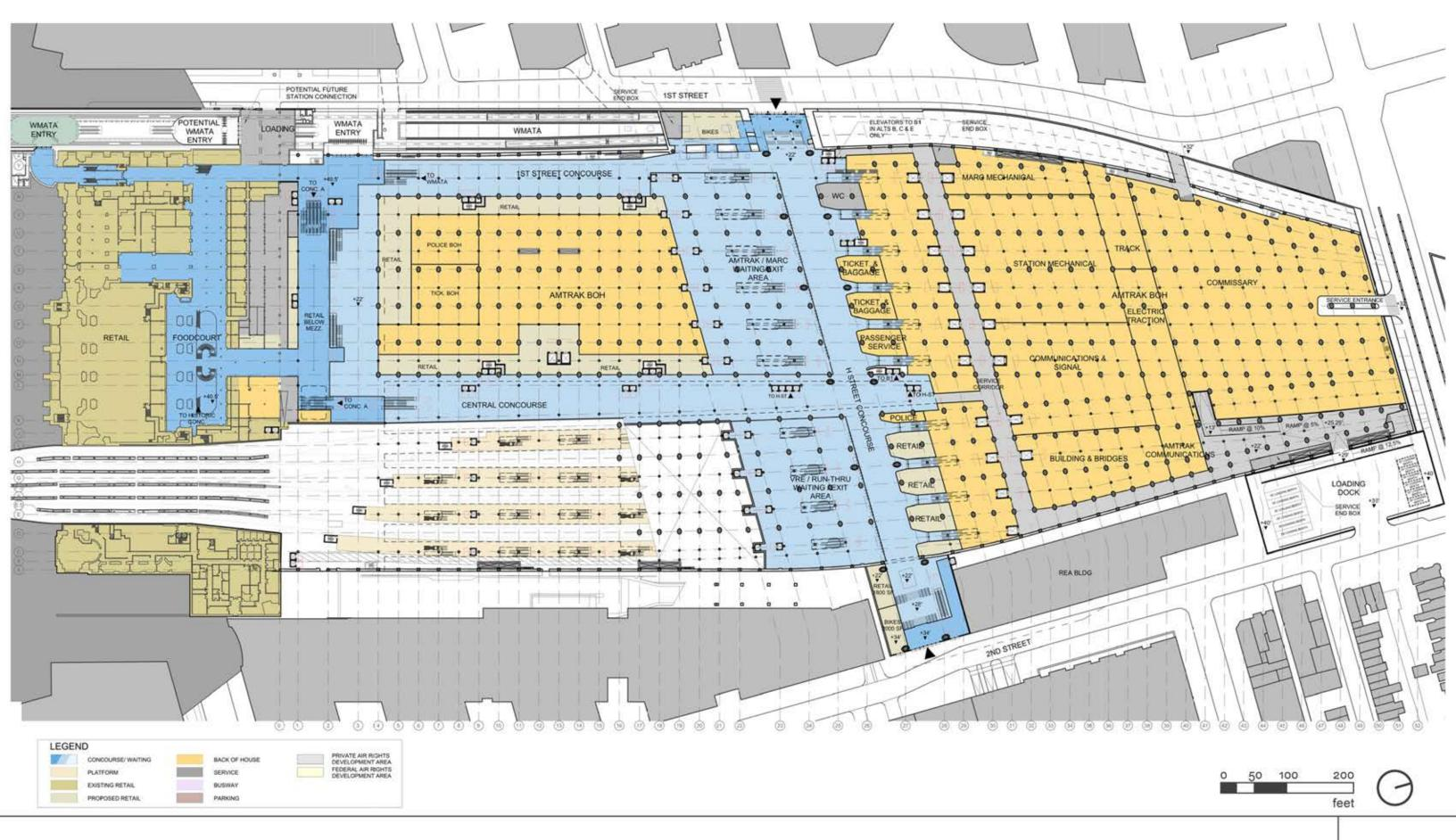






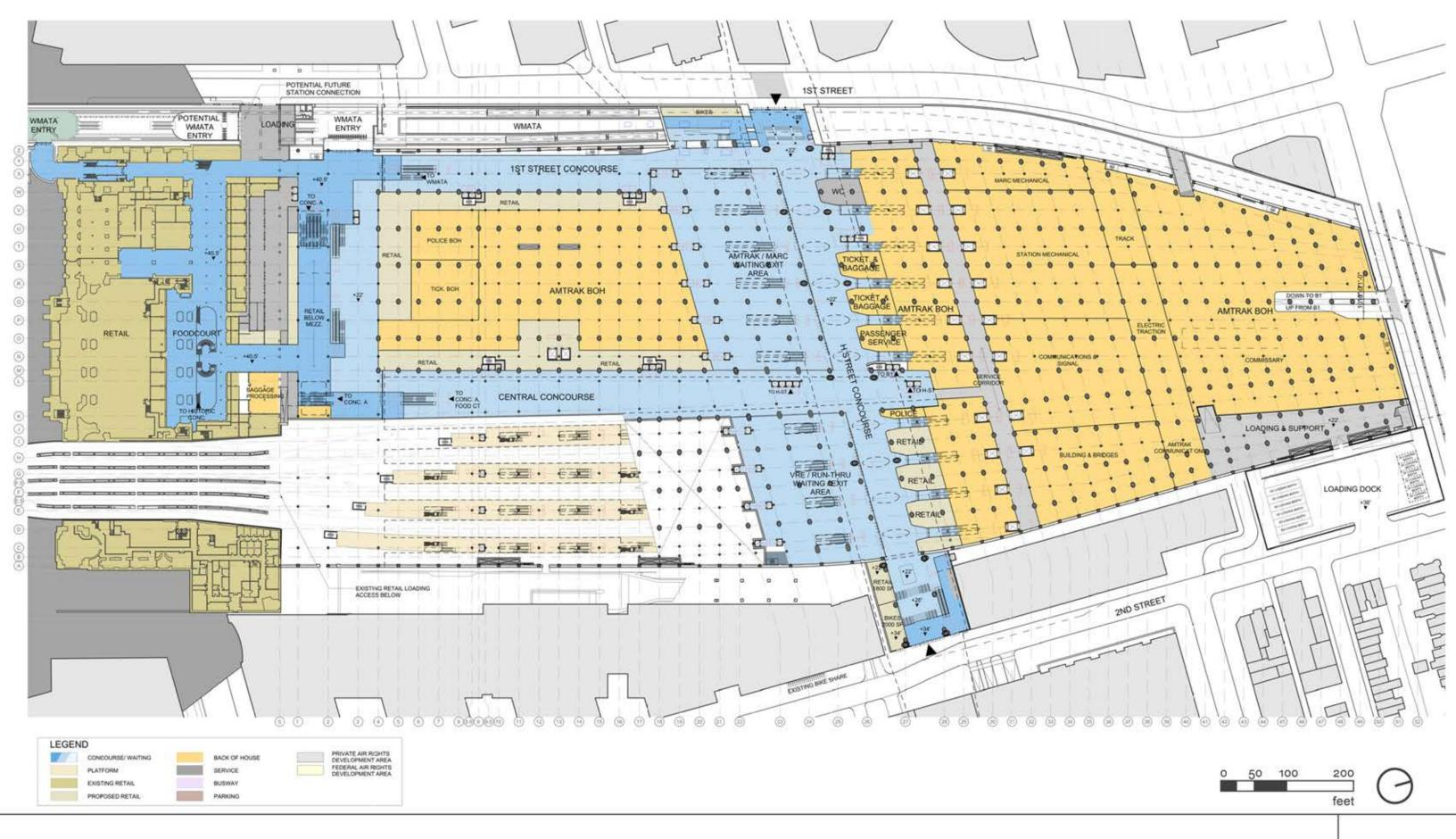


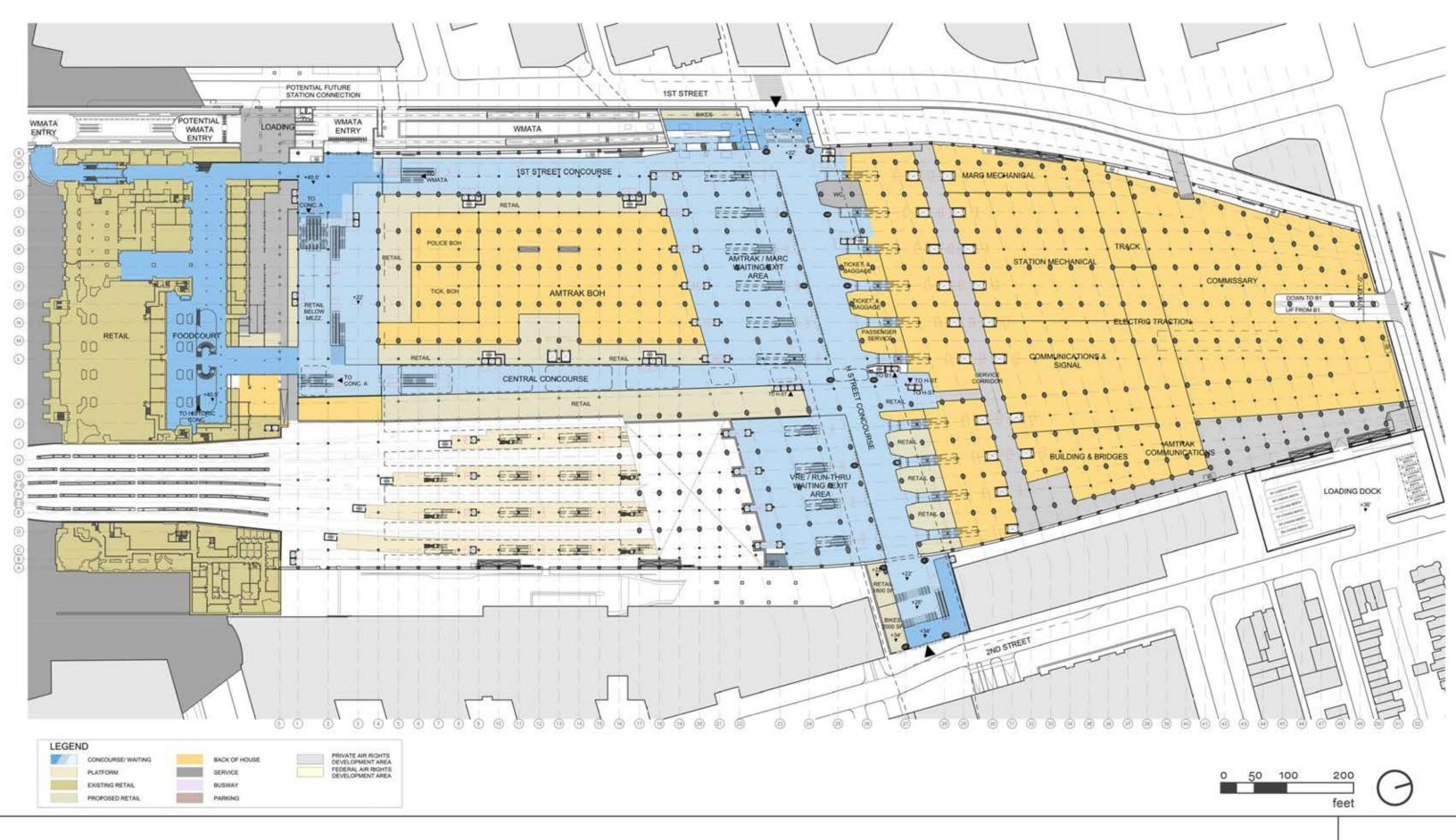


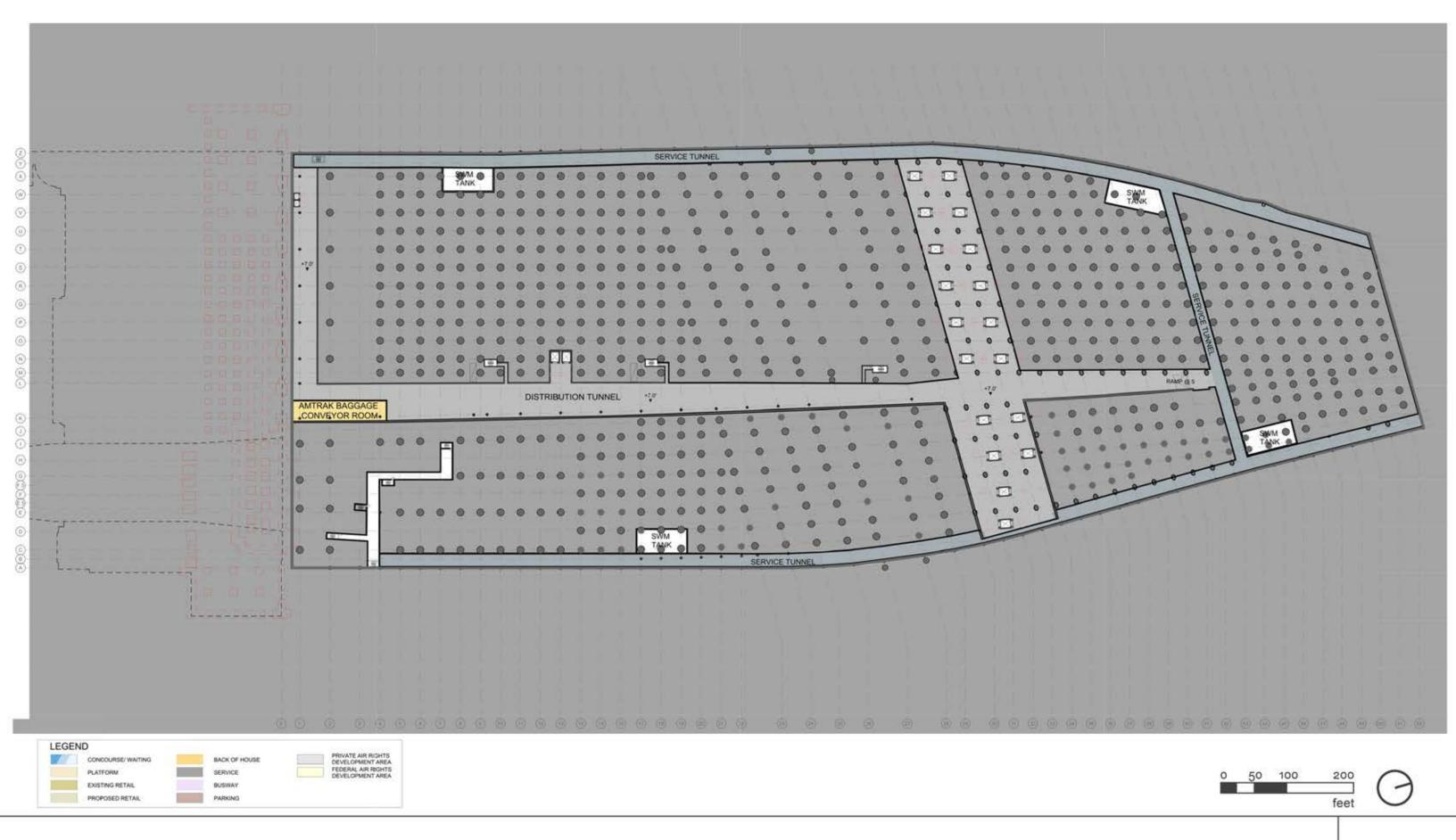


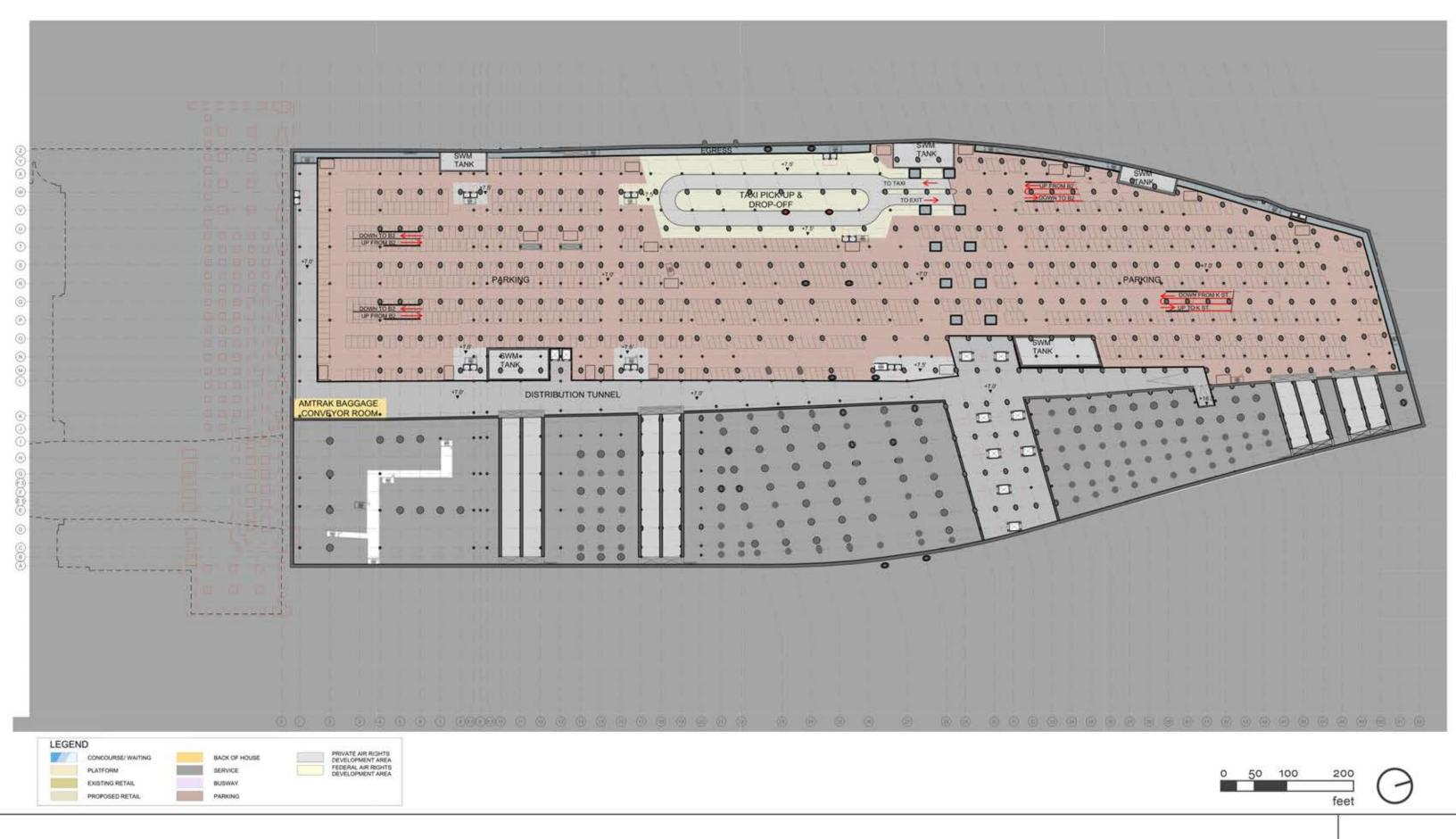
DRAWING NO.

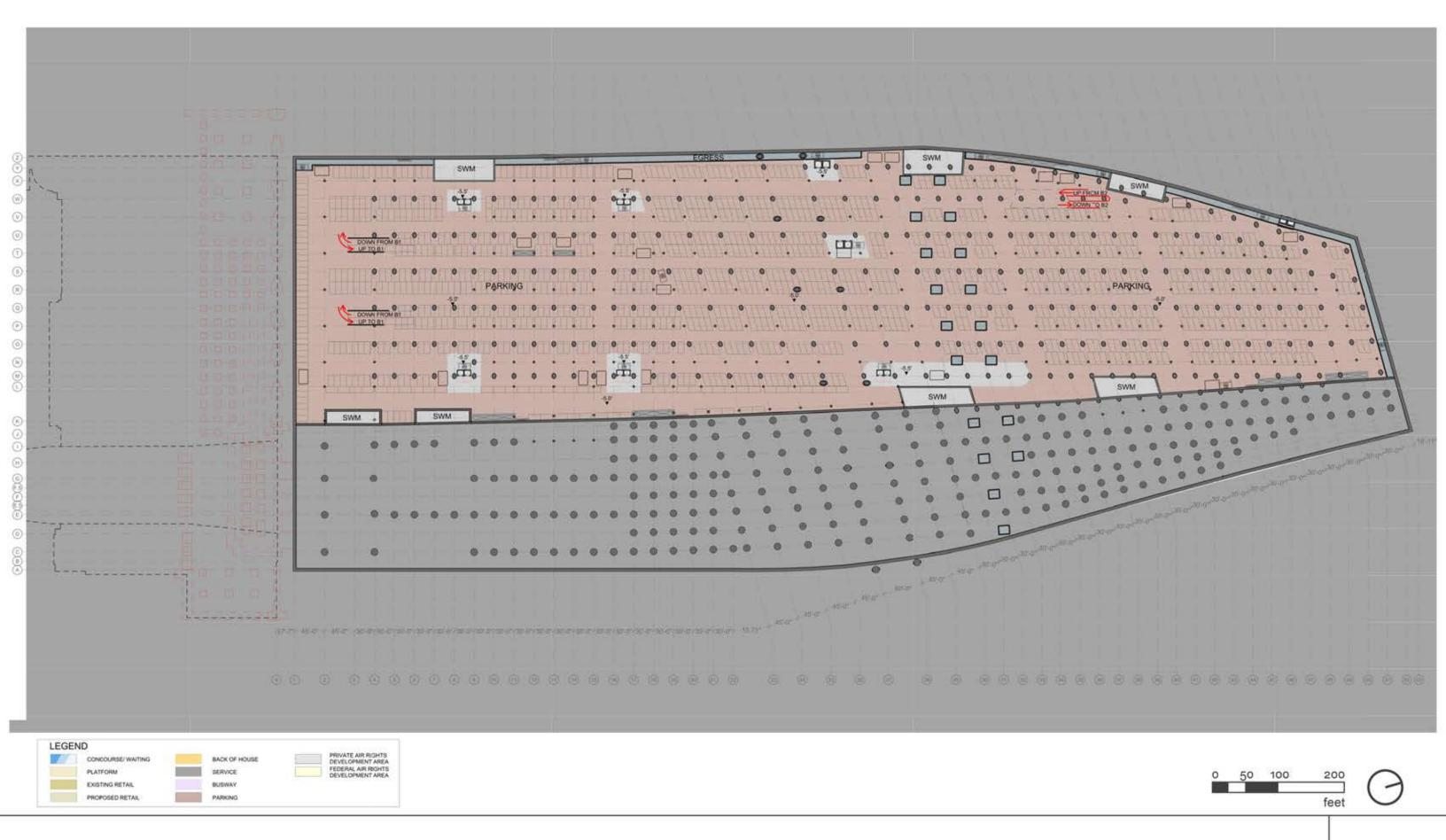
031



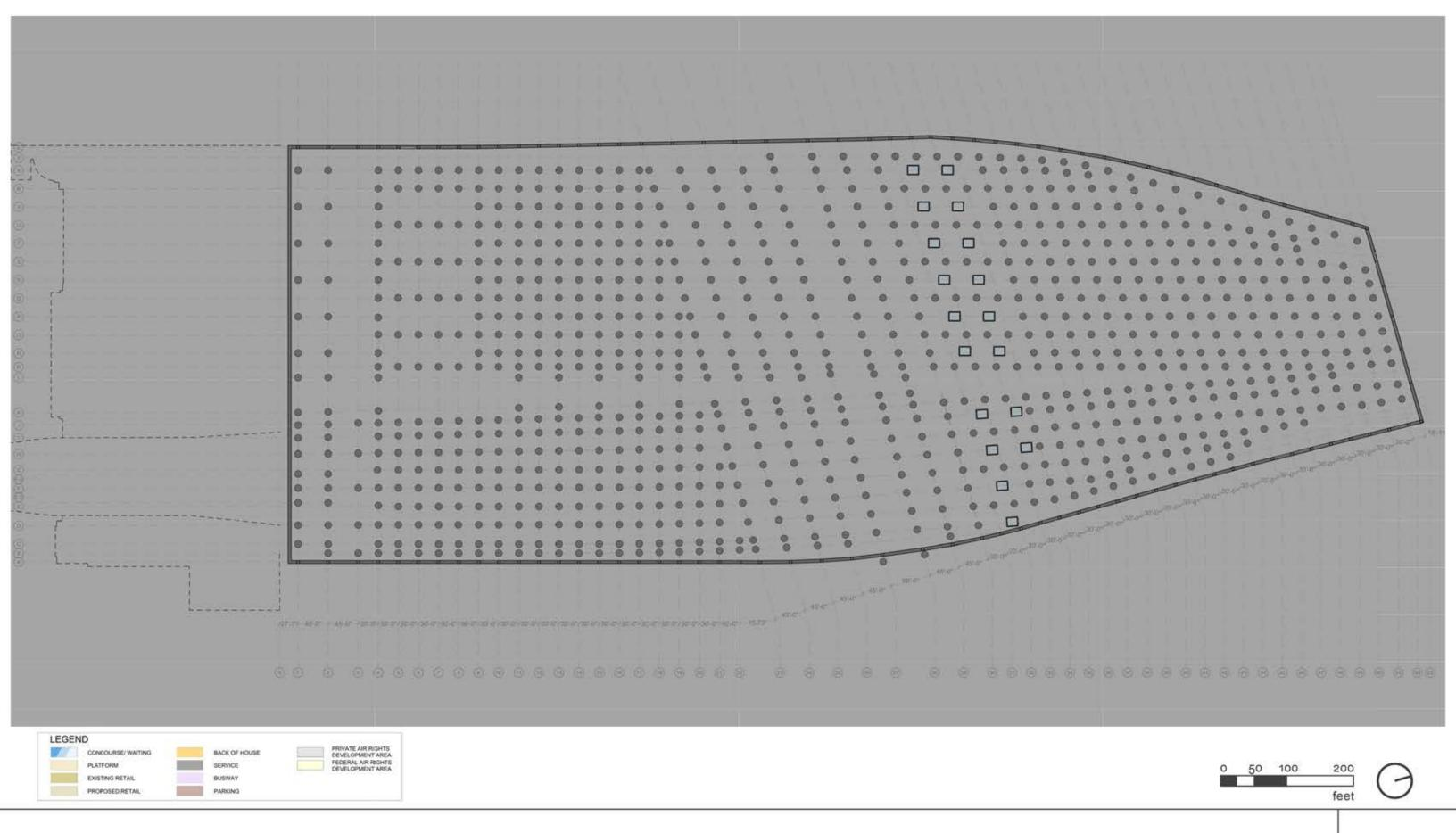


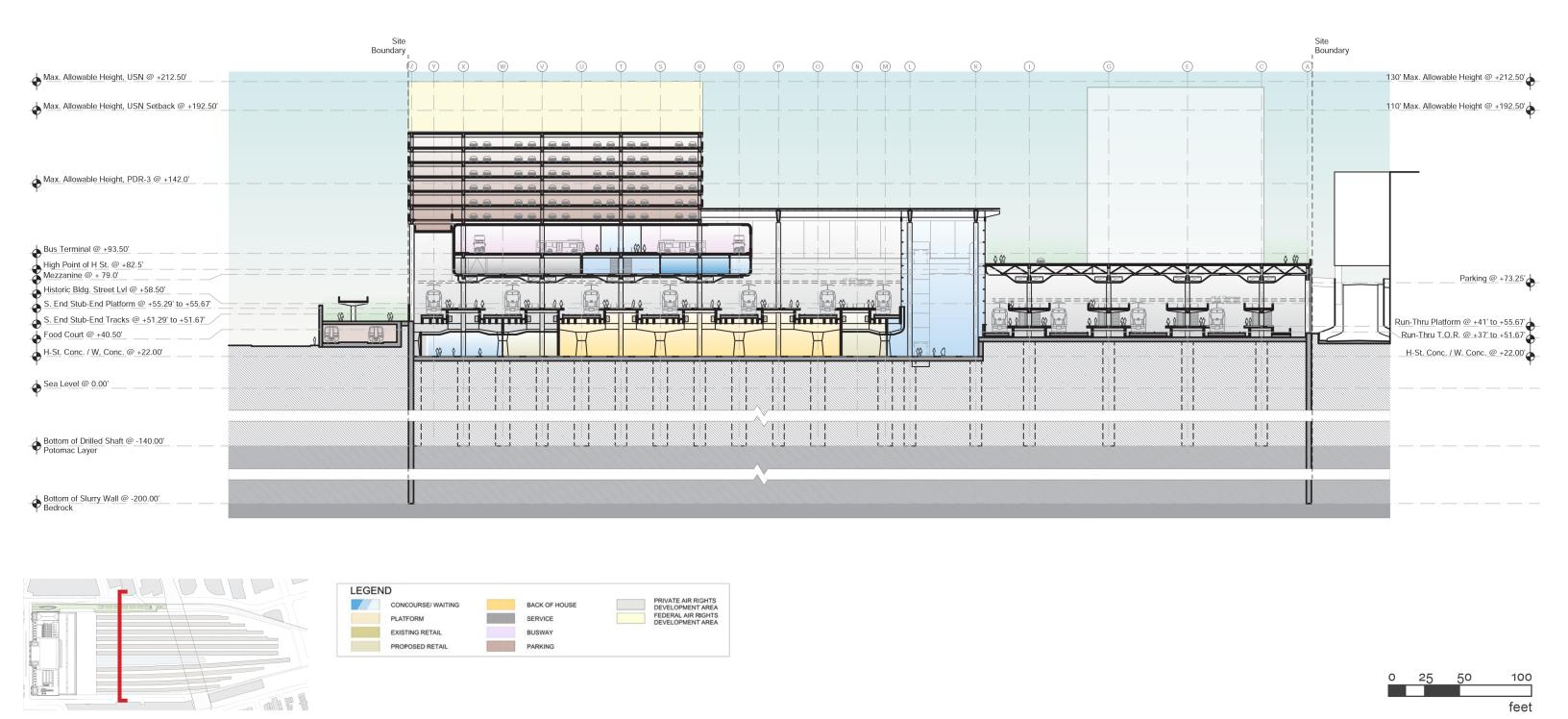


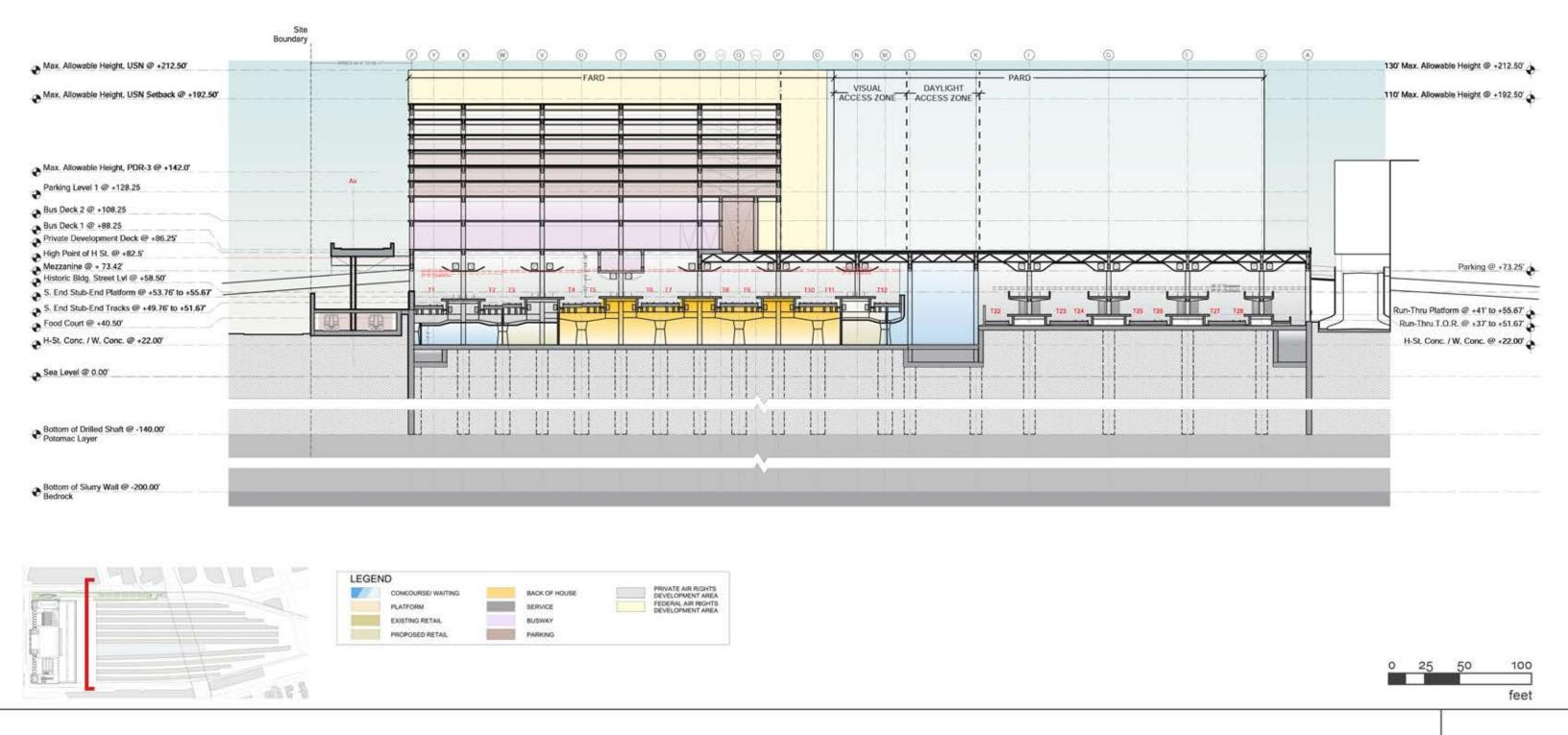


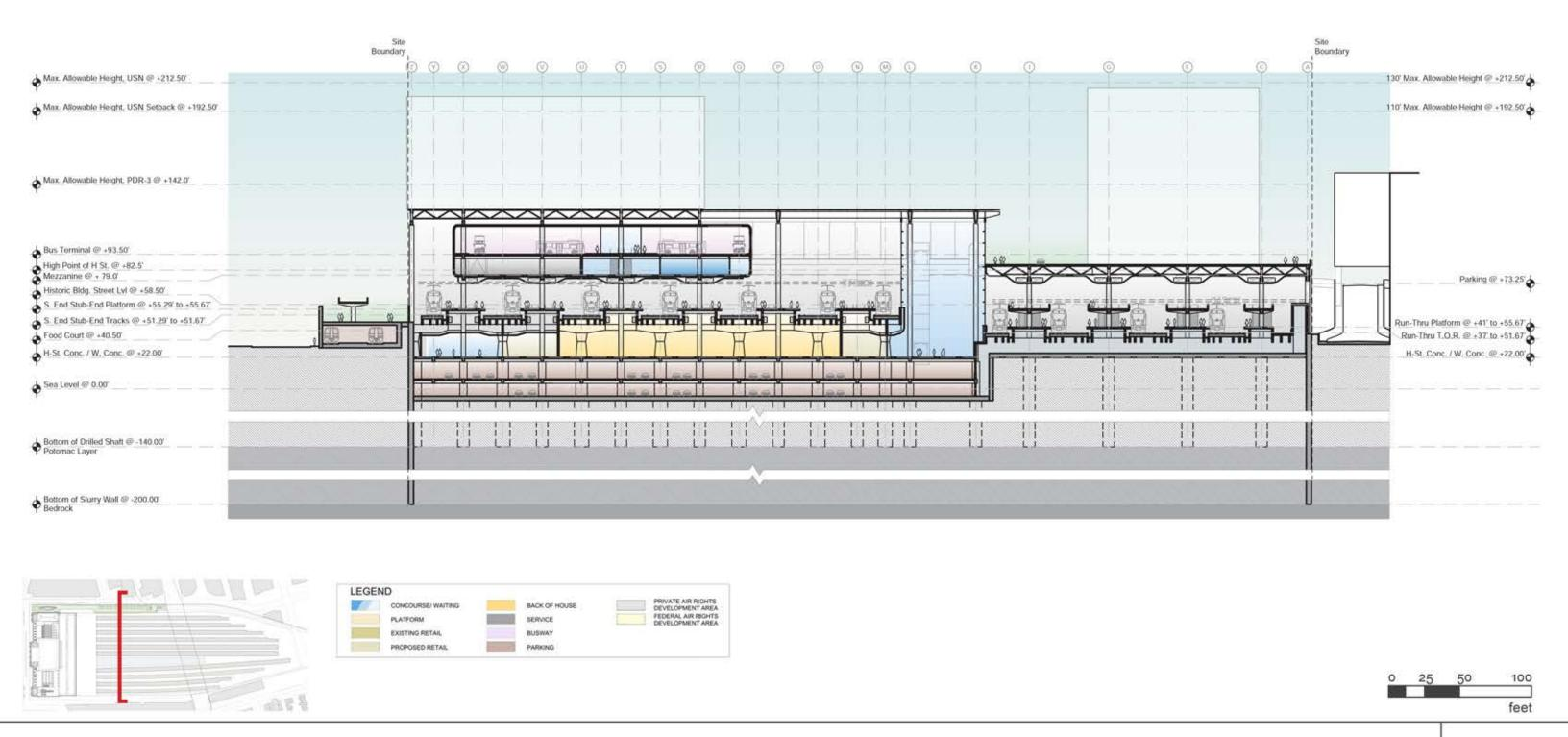


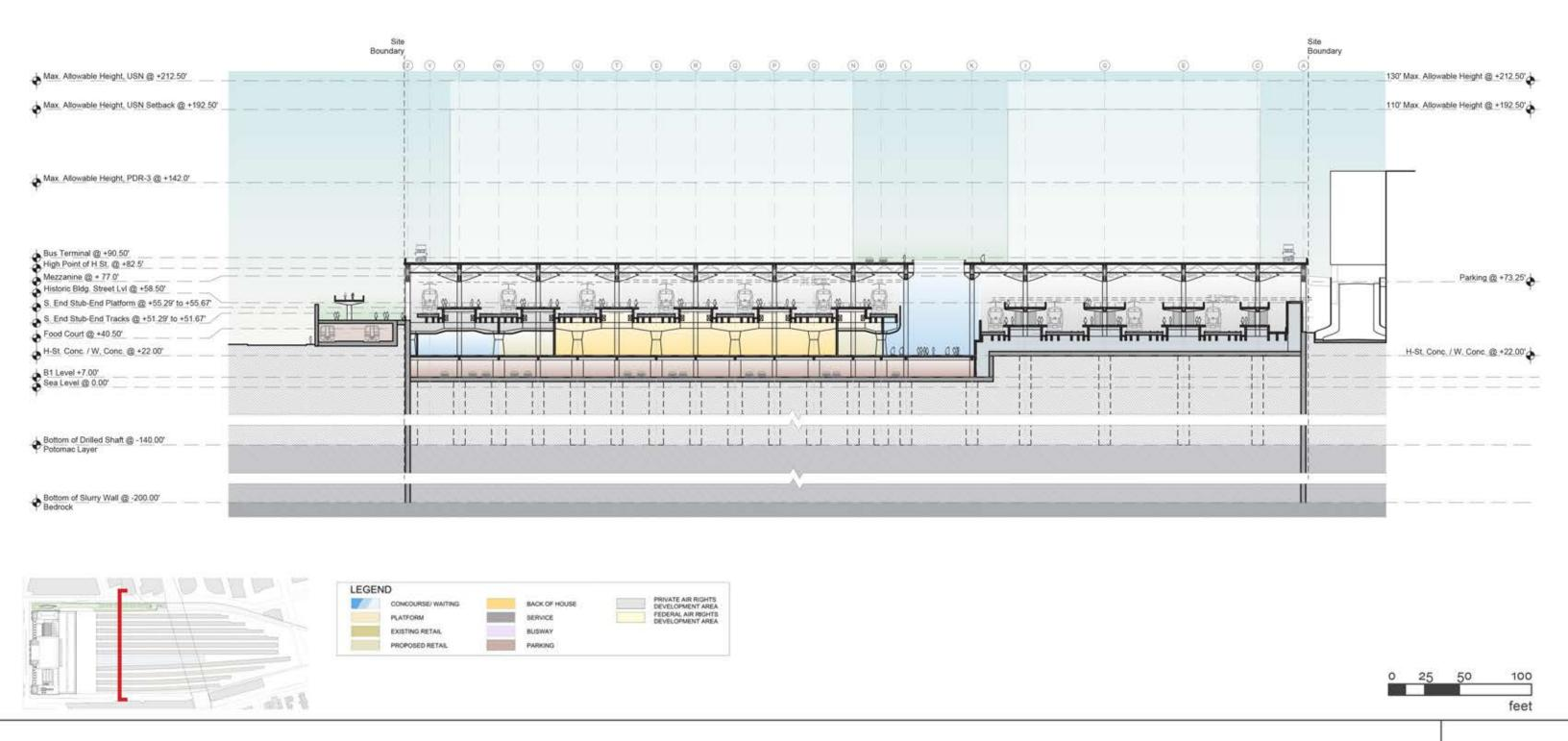
DRAWING NO.

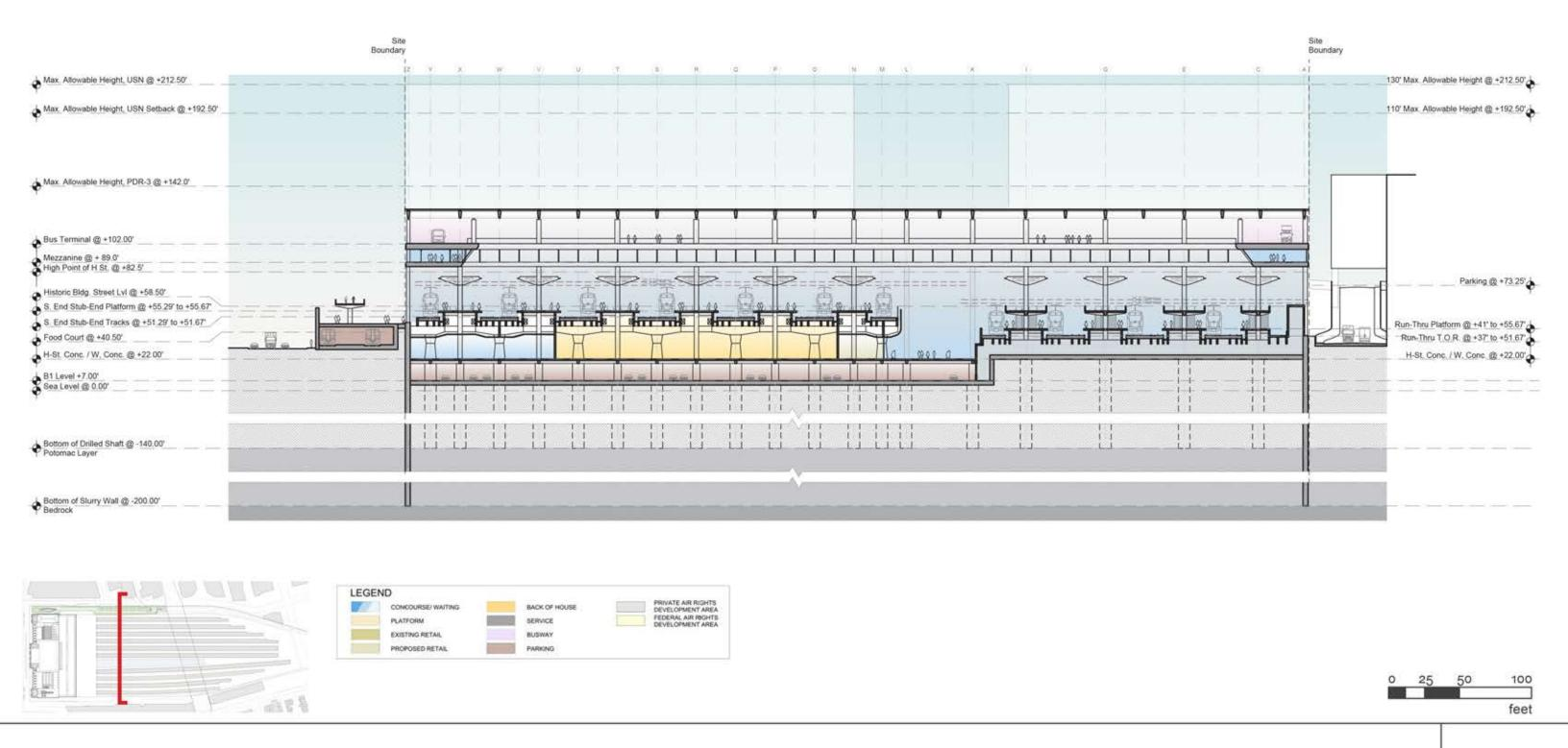


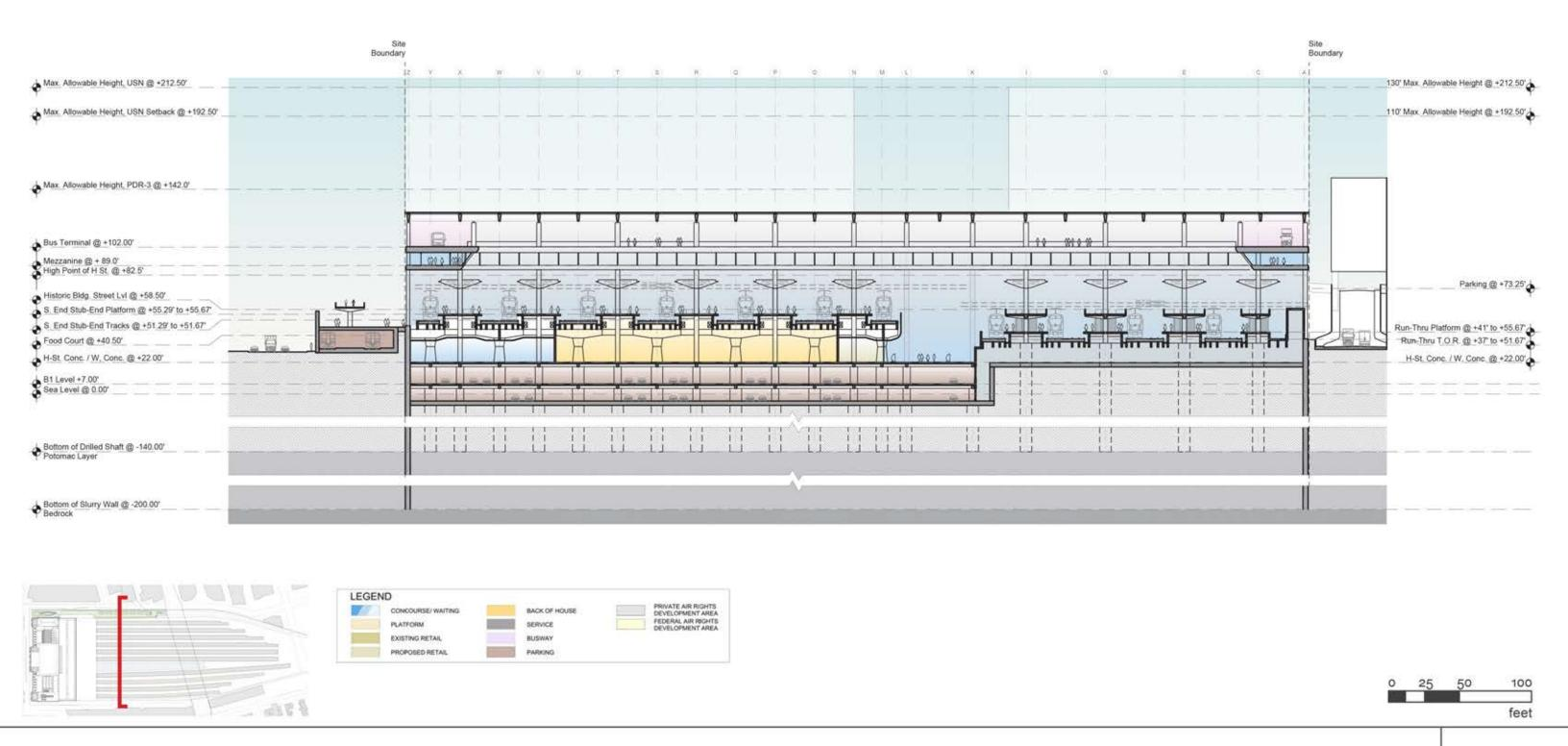


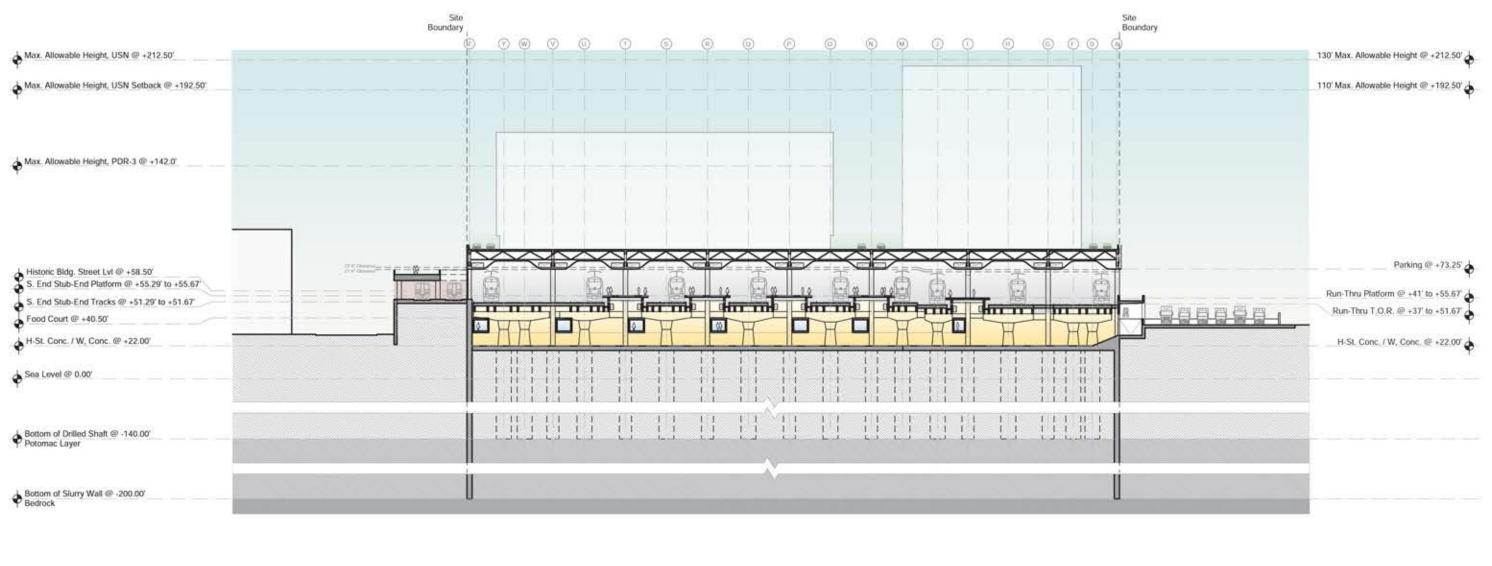




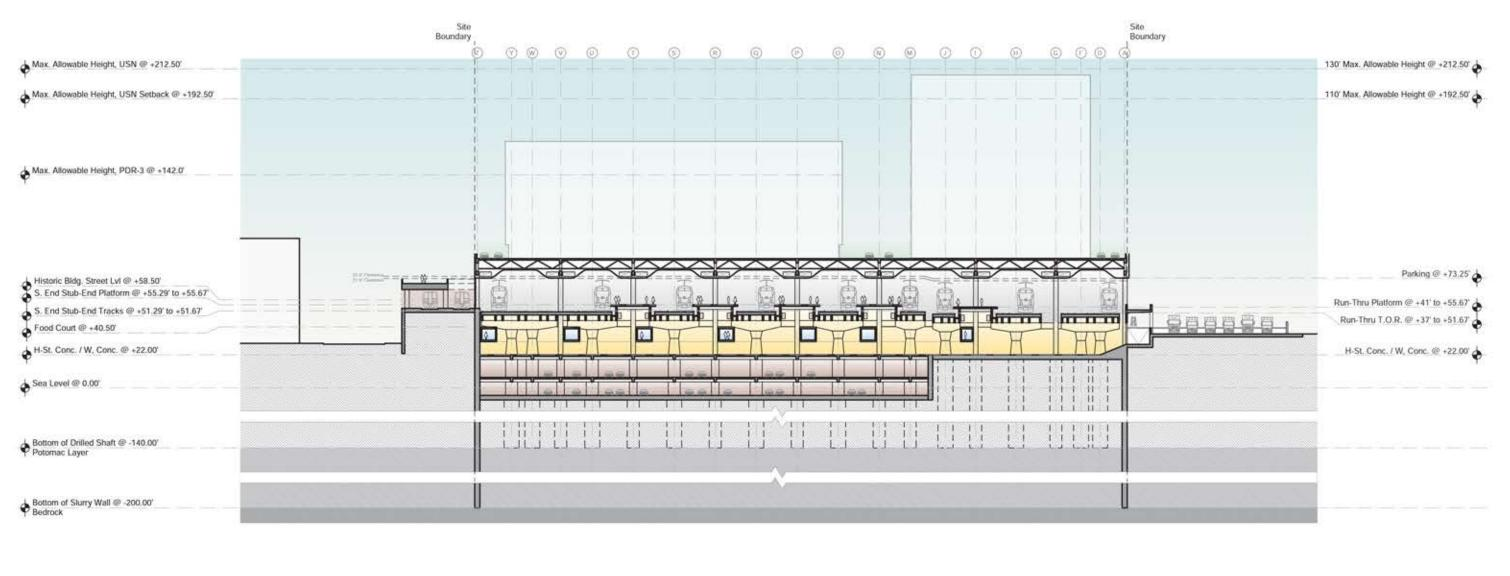




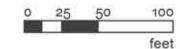


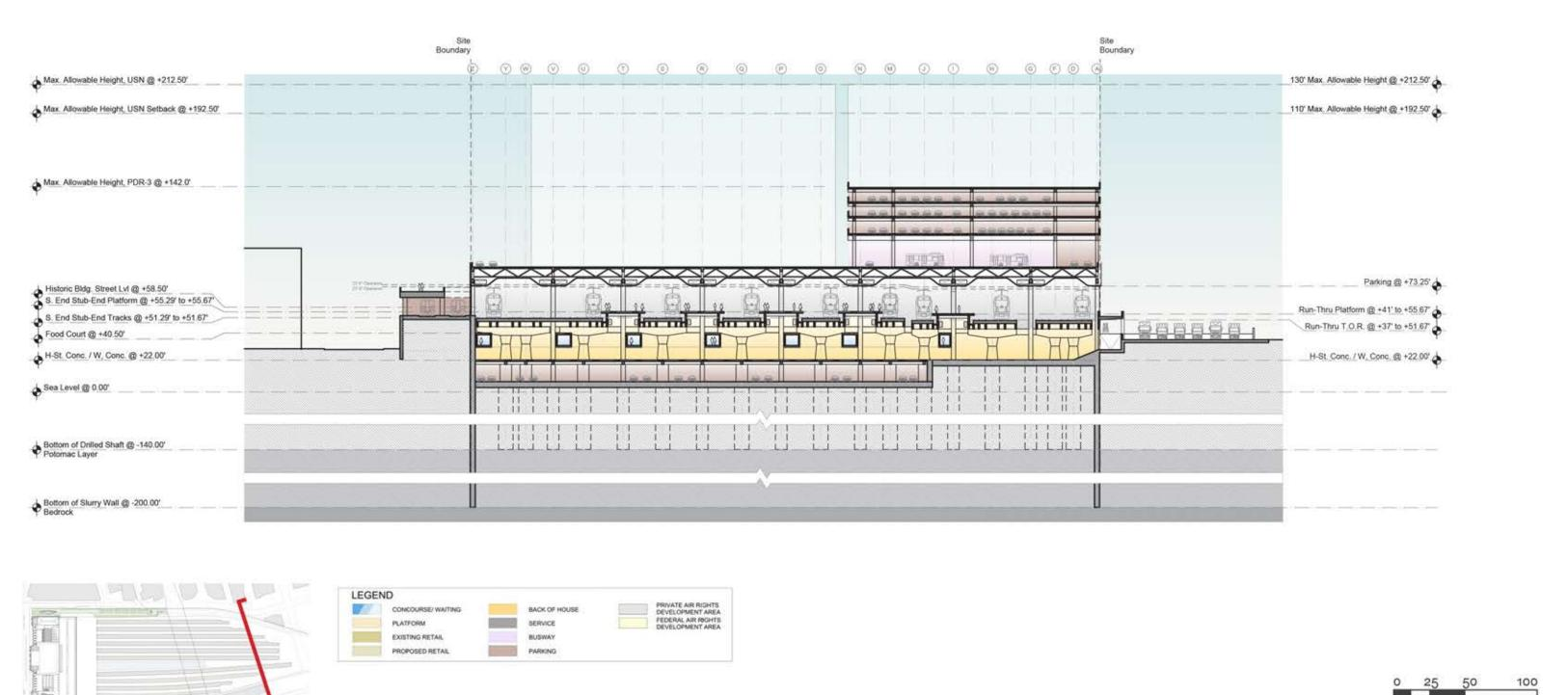


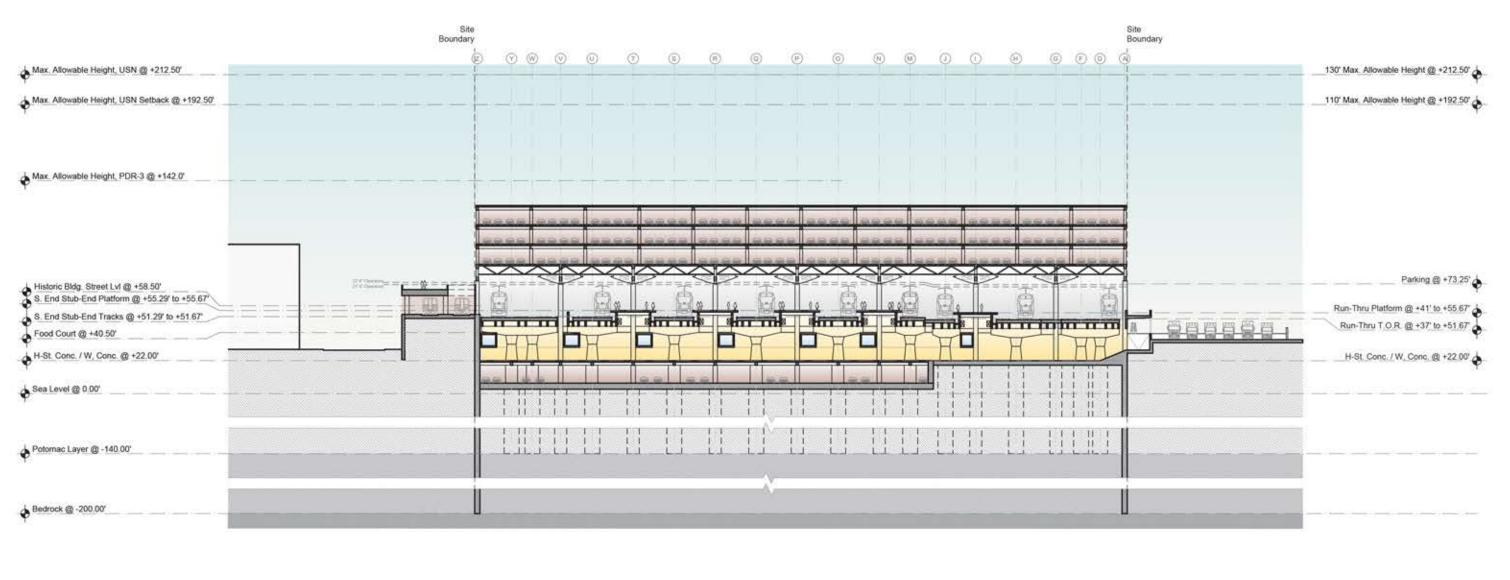




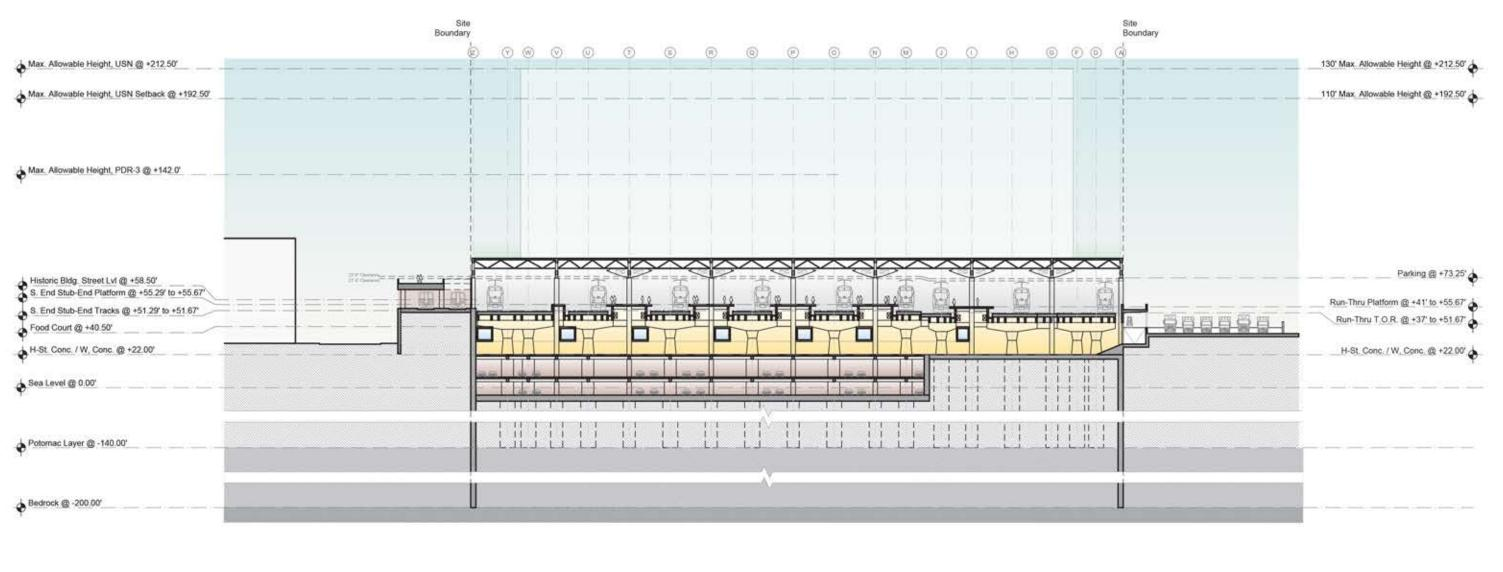




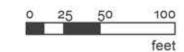


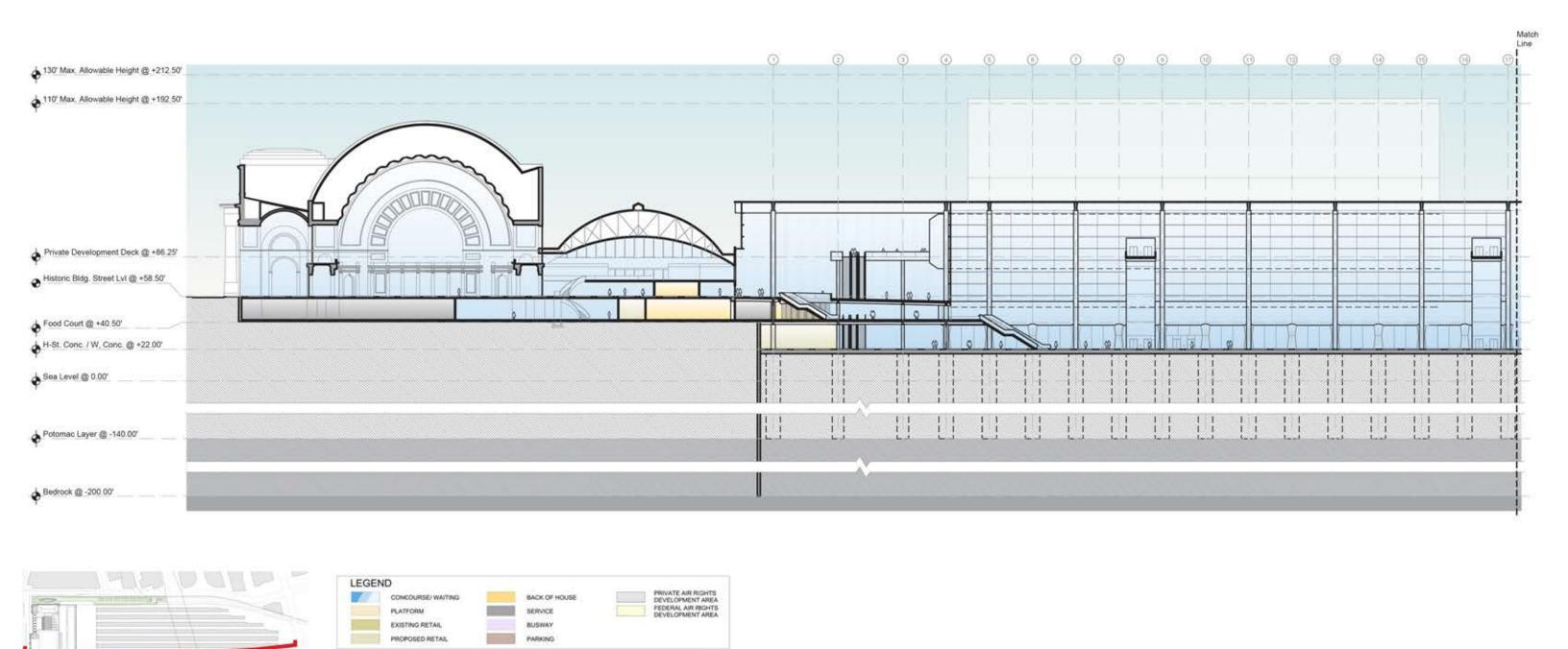


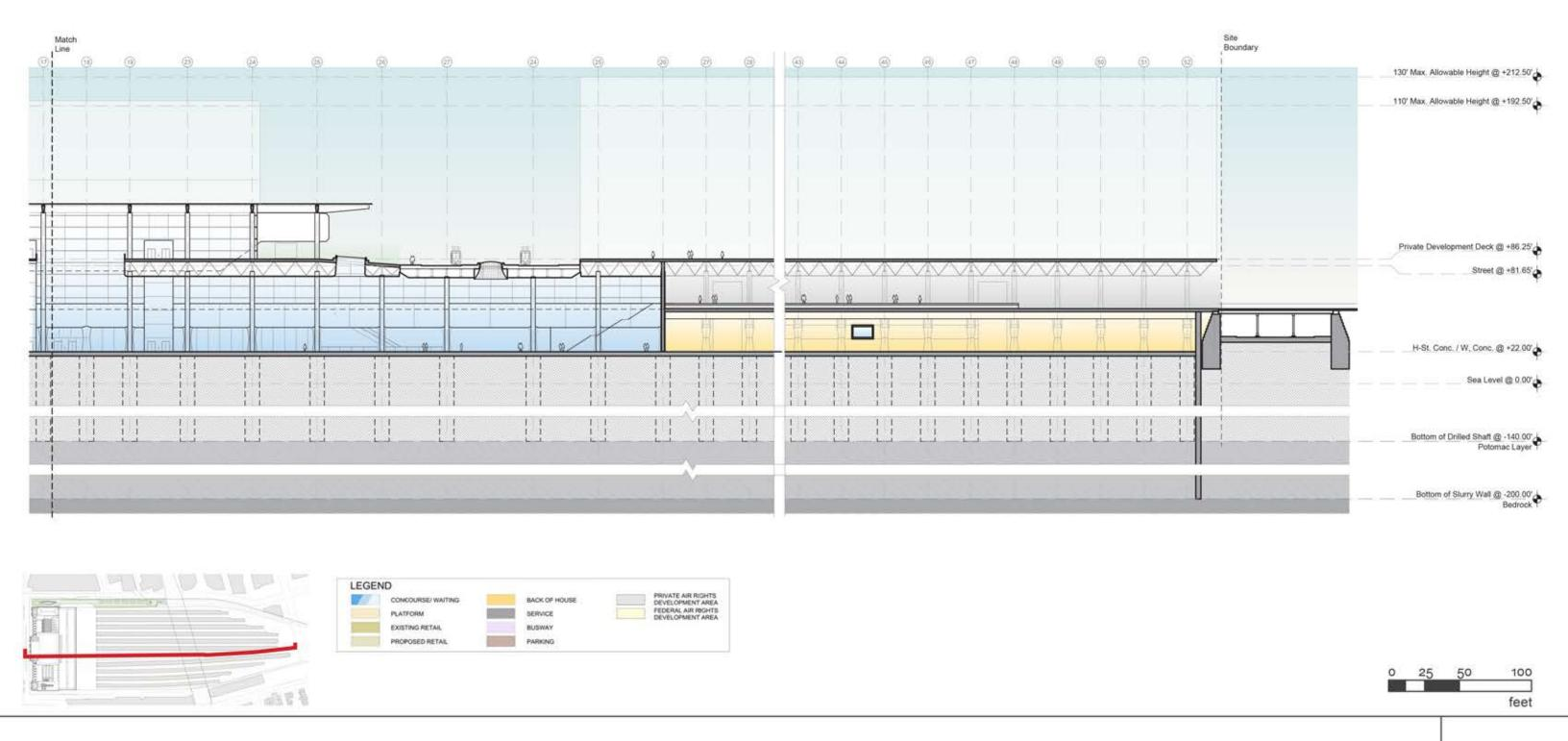


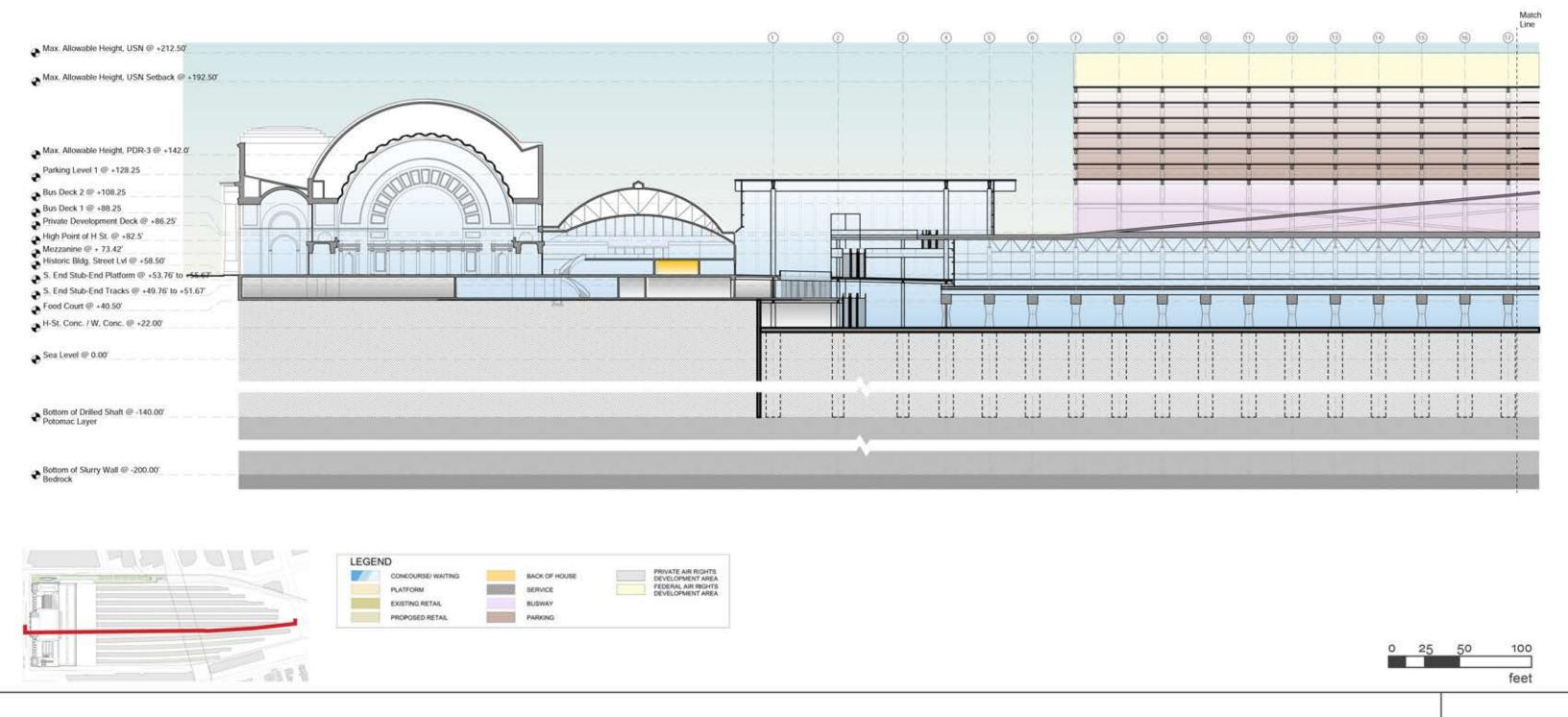


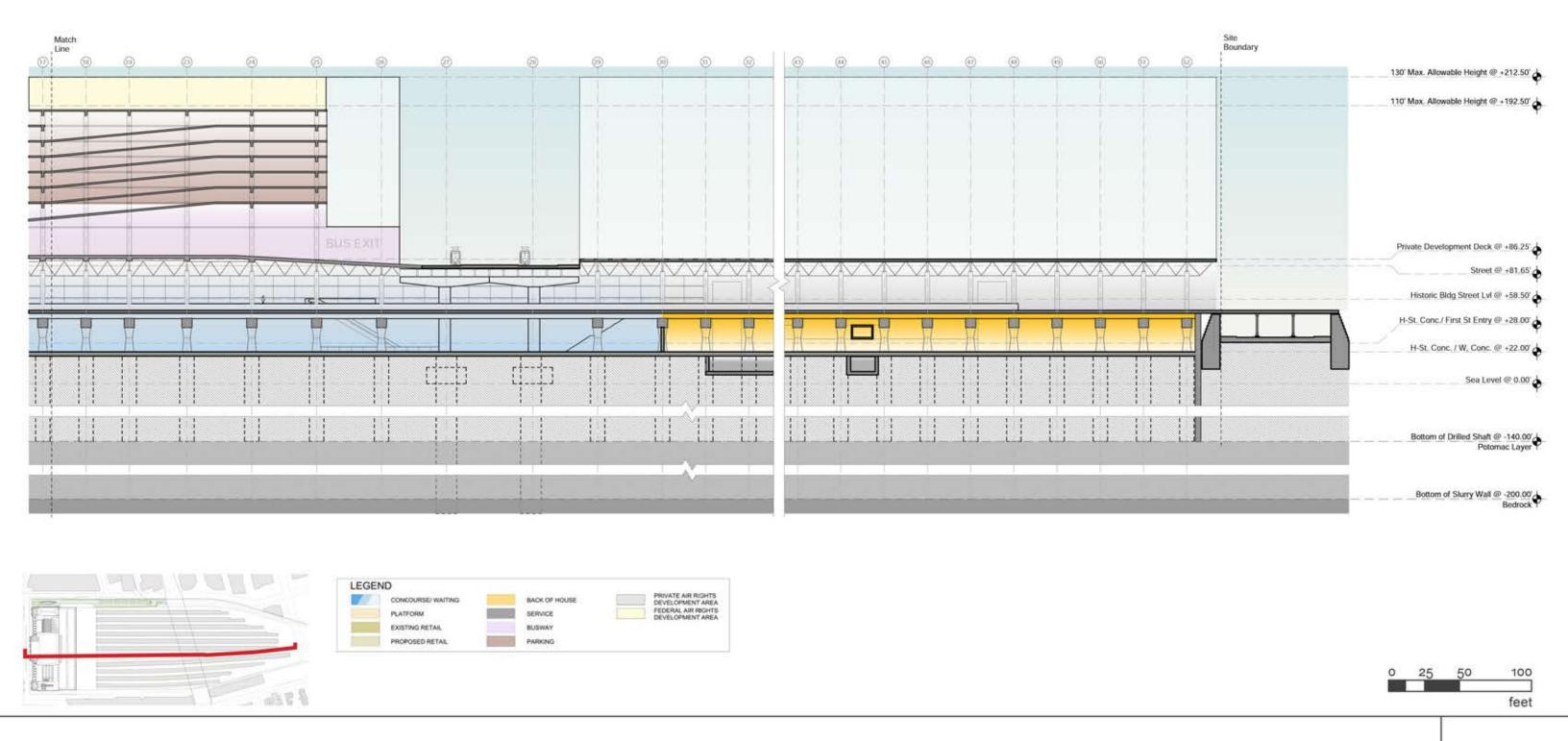


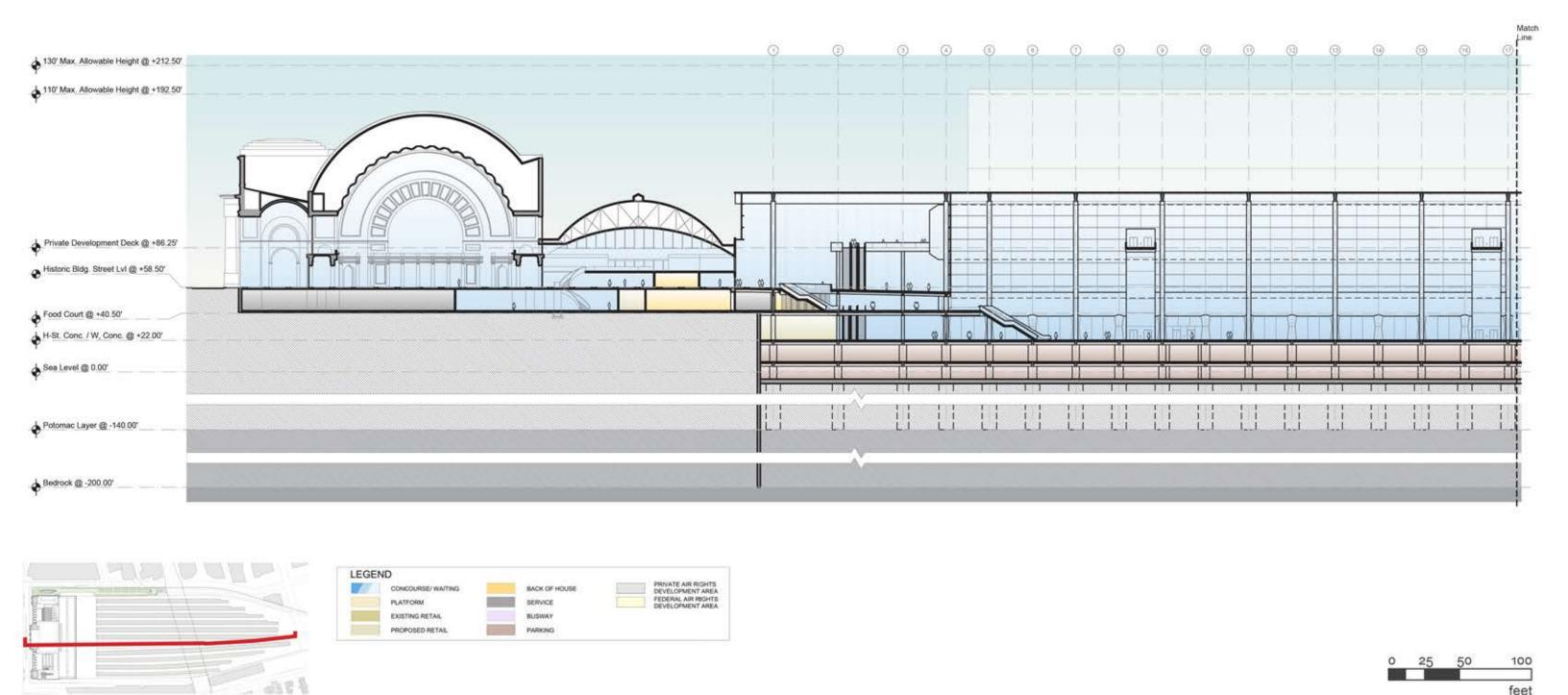


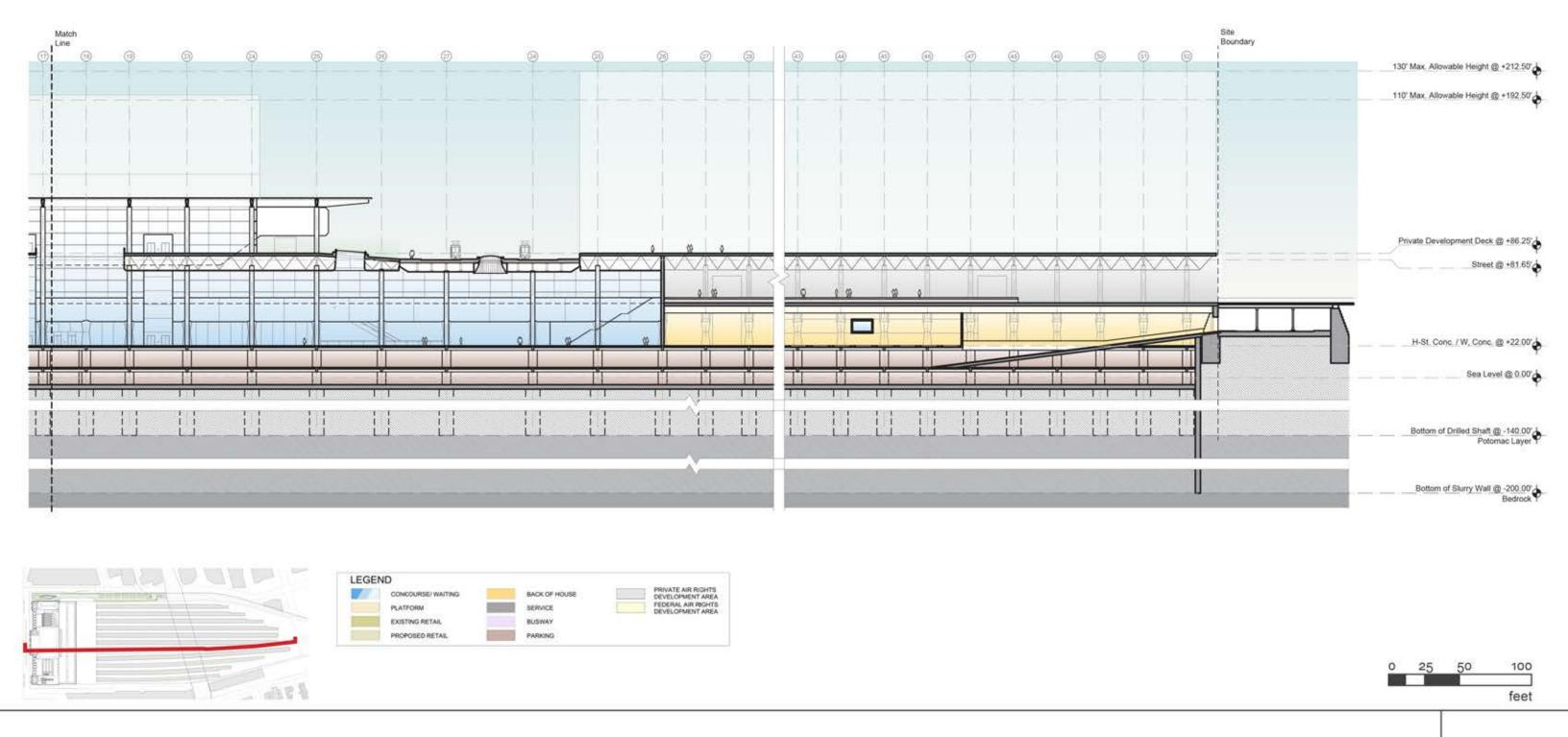


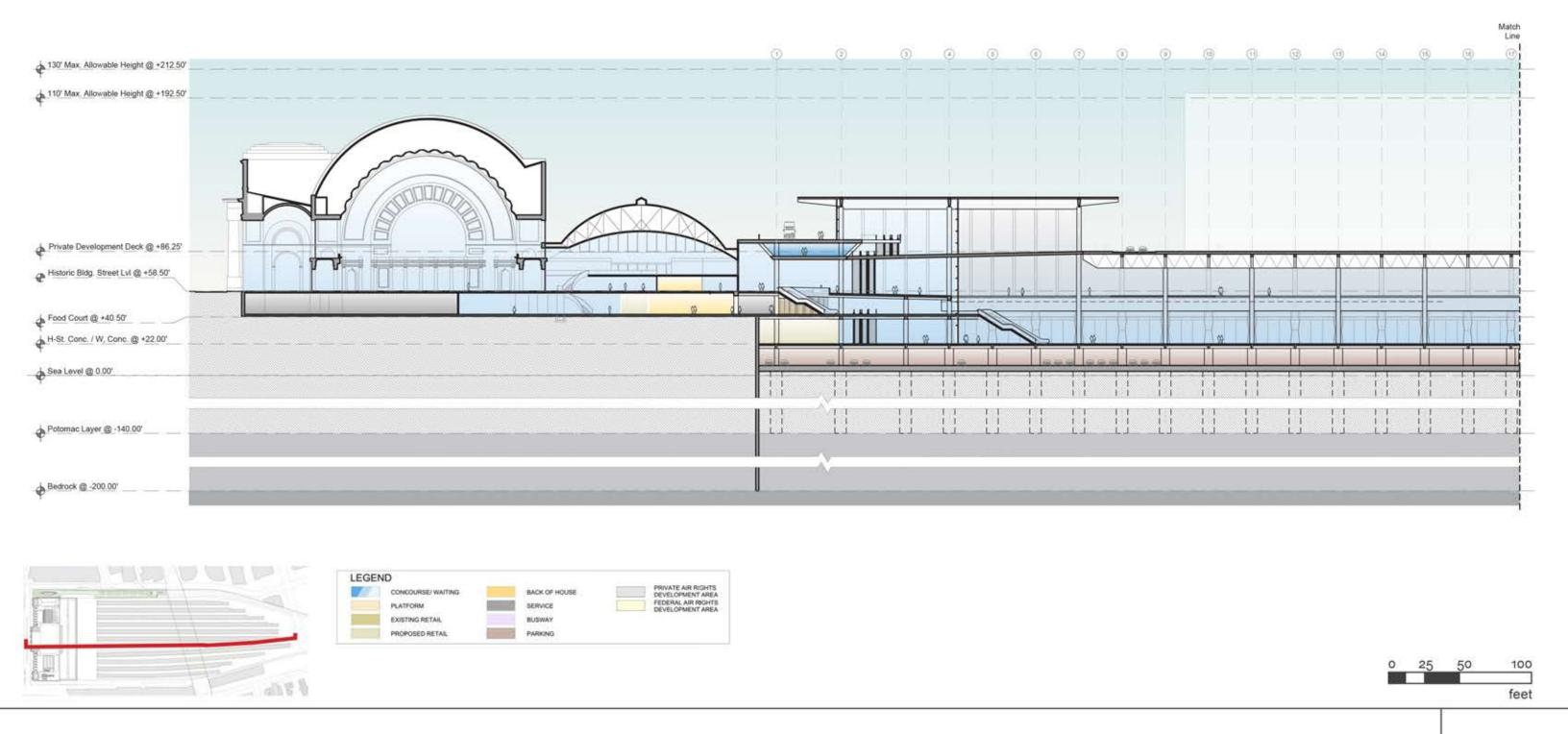


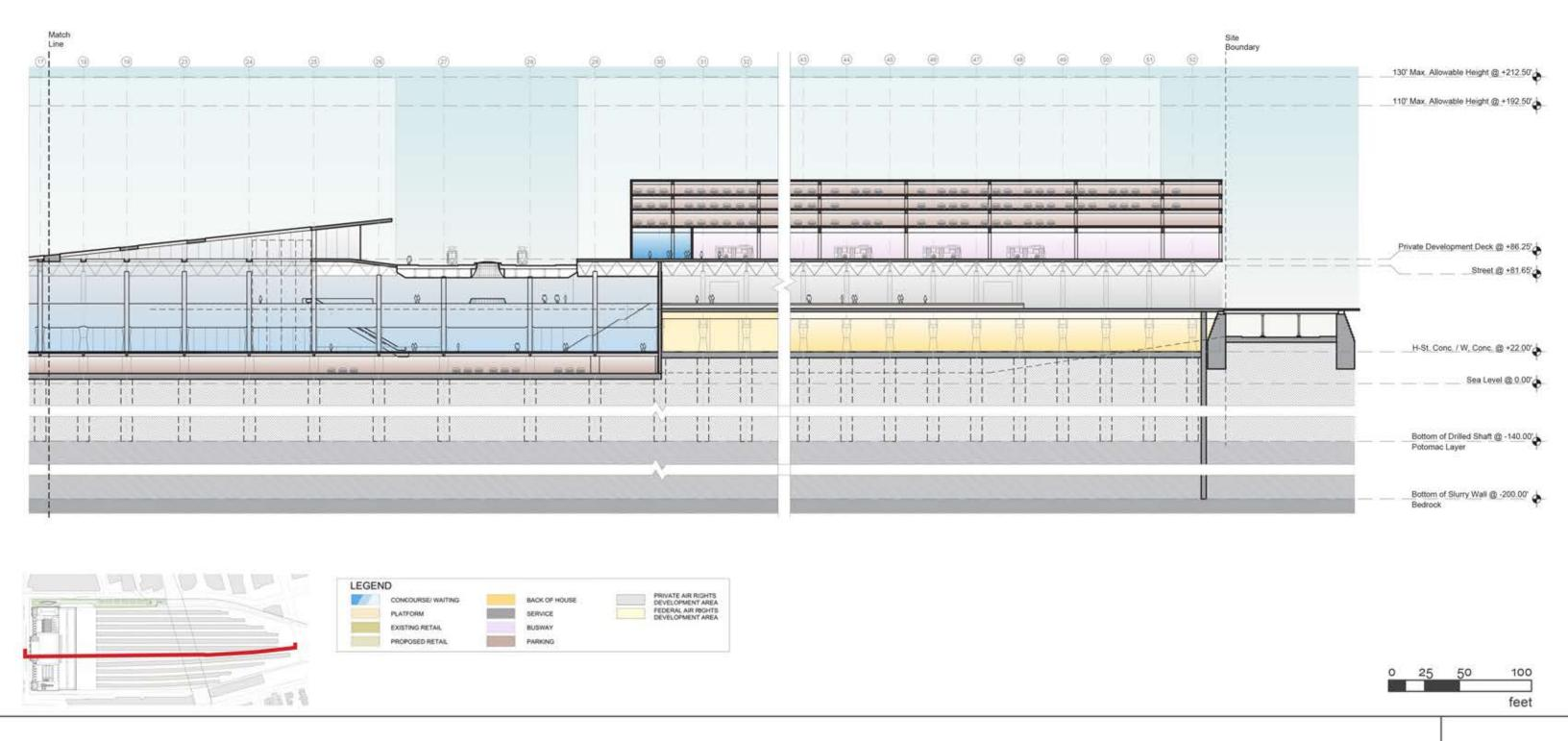


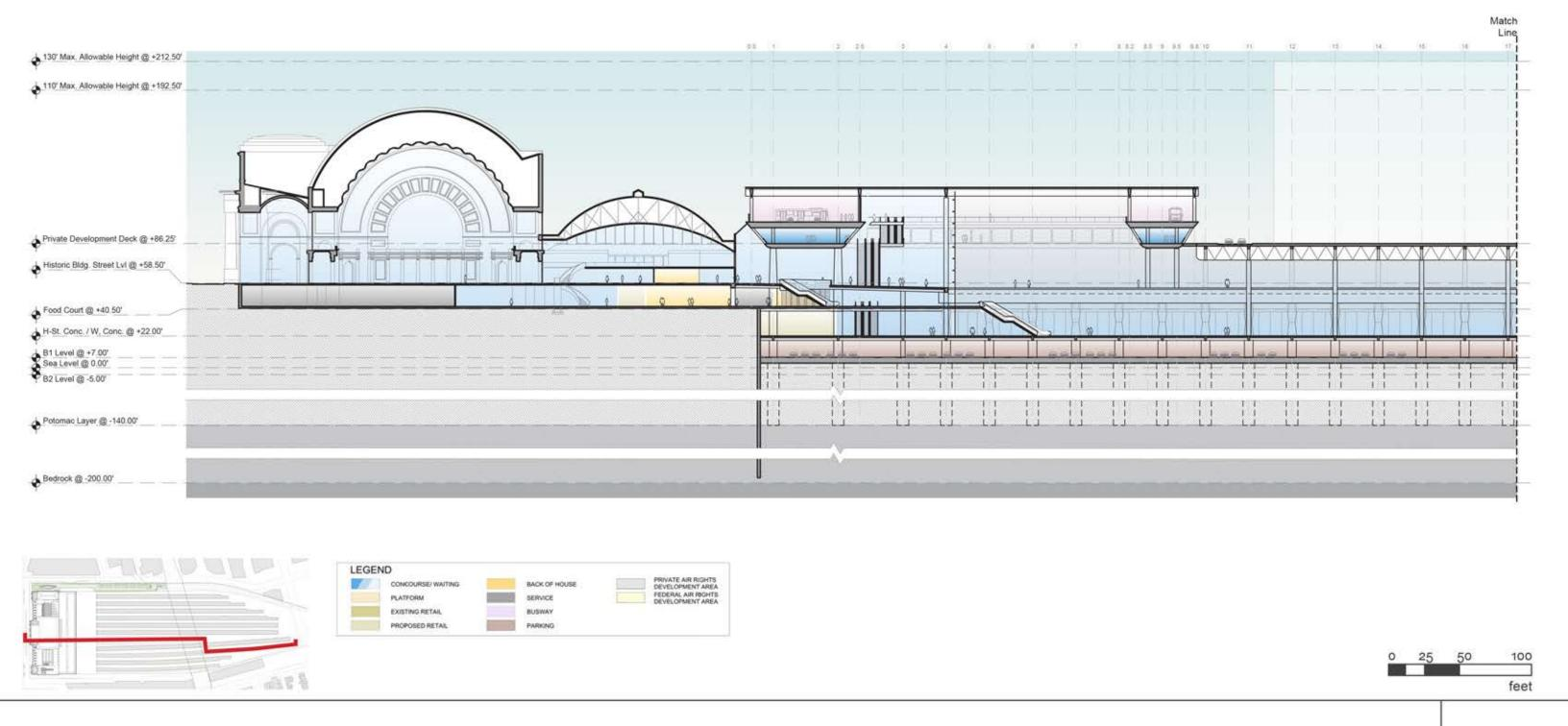


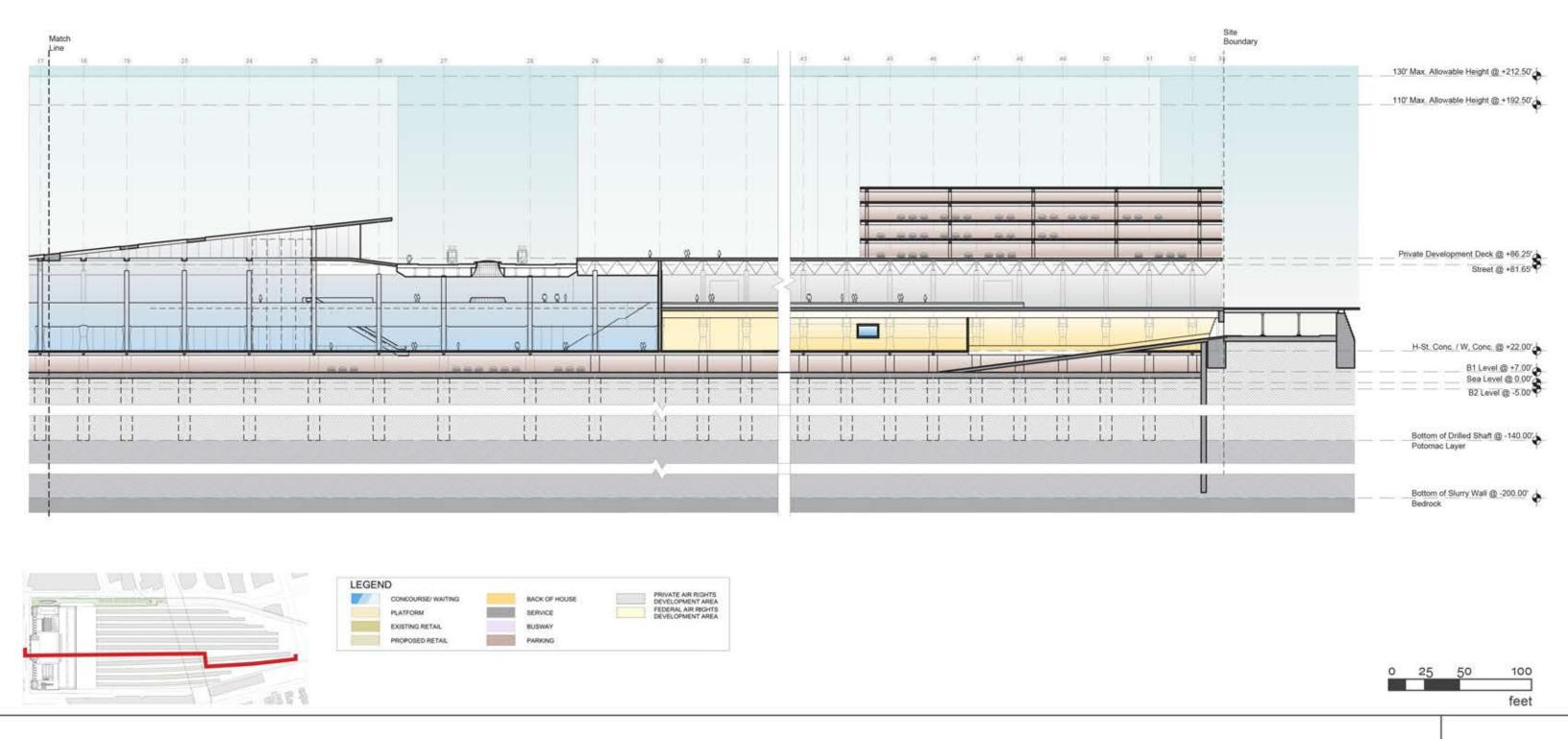


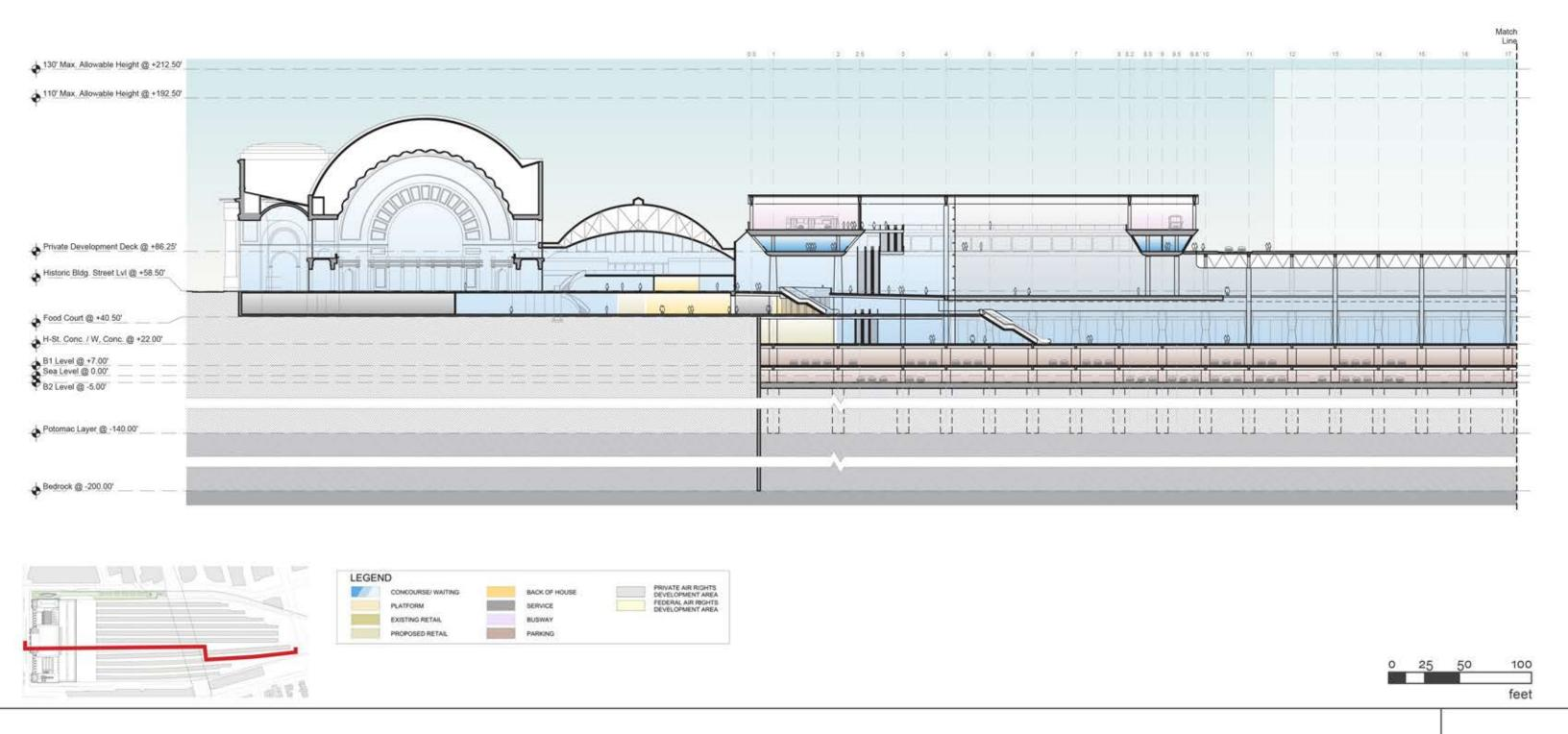





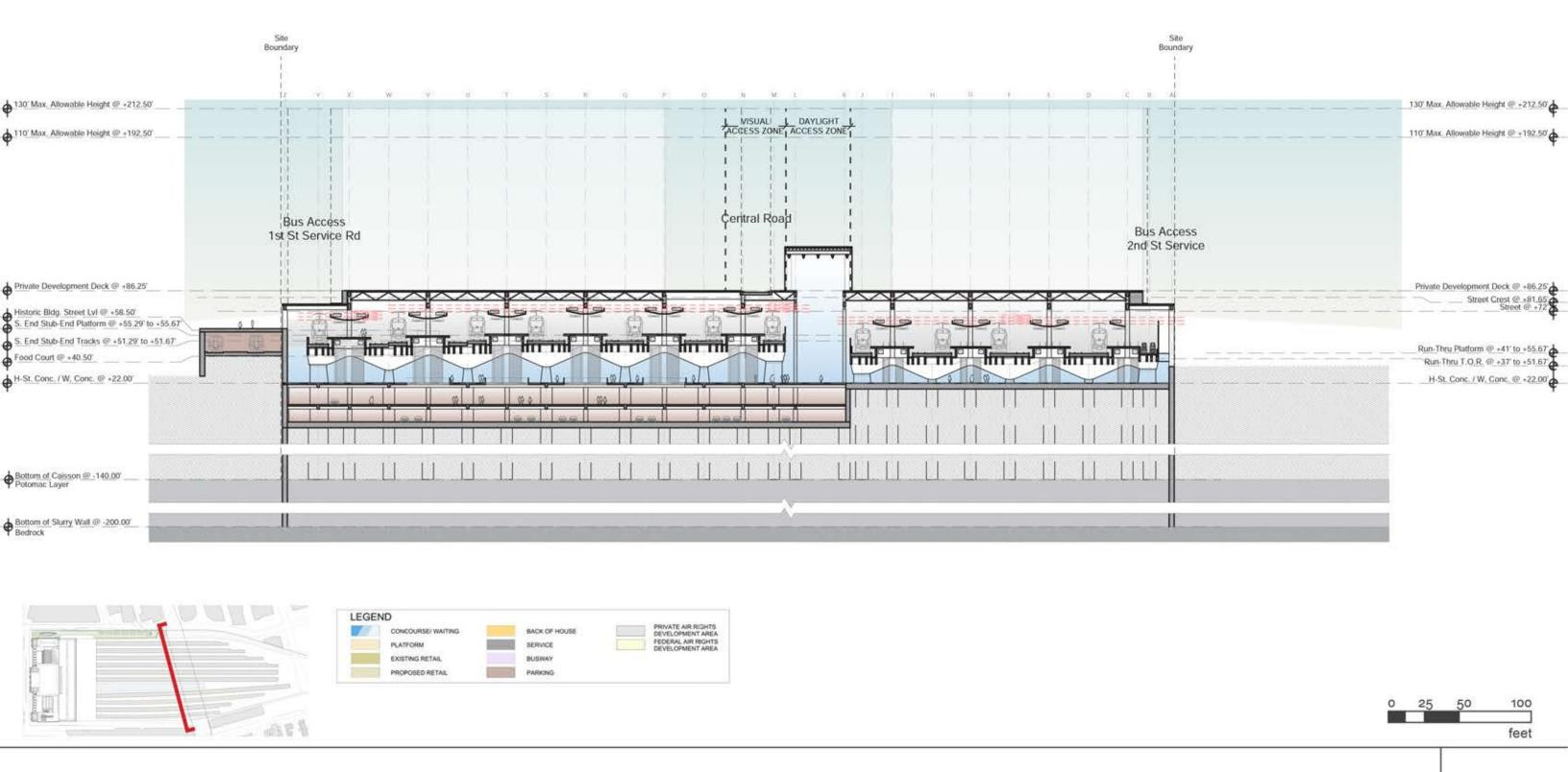





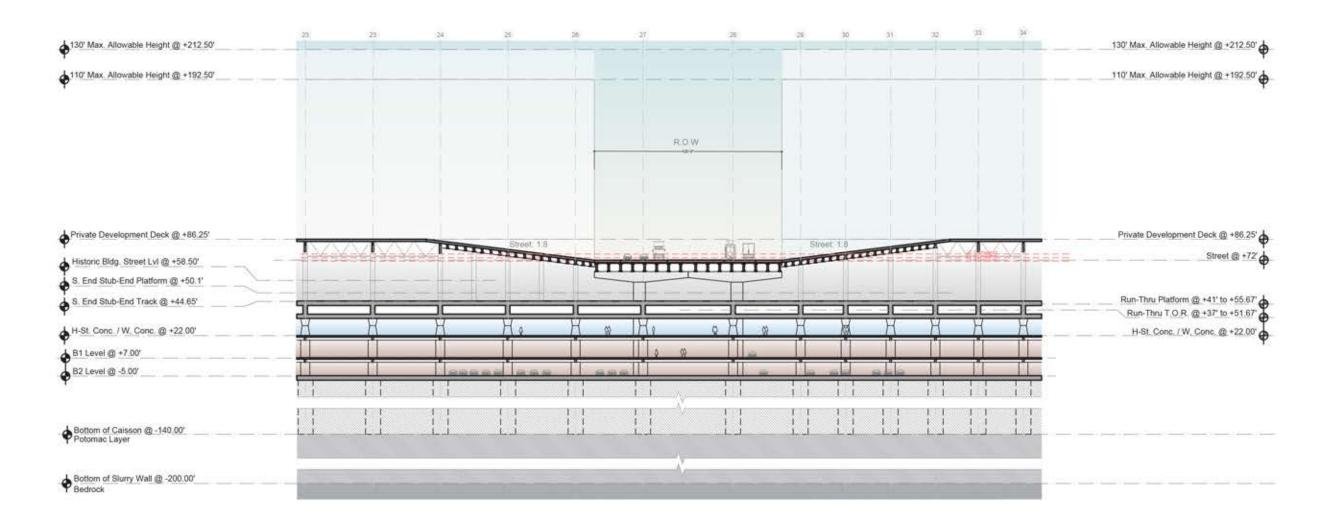












PRIVATE AIR RIGHTS DEVELOPMENT AREA FEDERAL AIR RIGHTS DEVELOPMENT AREA

